SIRENGOLD

Reefton Goldfield, New Zealand

Investor Presentation – 16 June 2022

Disclaimer and Forward-looking Statements



These presentation materials (**Presentation Materials**) have been prepared by Siren Gold Limited ACN 619 211 826 (**Company**). By receiving the Presentation Materials, you acknowledge and represent to the Company that you have read, understood and accepted the terms of this disclaimer. It is the responsibility of all recipients of these Presentation Materials to obtain all necessary approvals to receive these Presentation Materials and receipt of the Presentation Materials will be taken by the Company to constitute a representation and warranty that all relevant approvals have been obtained.

NOT AN OFFER

These Presentation Materials are for information purposes only. The Presentation Materials do not comprise a prospectus, product disclosure statement or other offering document under Australian law (and will not be lodged with the Australian Securities and Investments Commission) or any other law. The Presentation Materials also do not constitute or form part of any invitation, offer for sale or subscription or any solicitation for any offer to buy or subscribe for any securities nor shall they or any part of them form the basis of or be relied upon in connection therewith or act as any inducement to enter into any contract or commitment with respect to securities. In particular, these Presentation Materials do not constitute an offer to sell or a solicitation to buy, securities in the United States of America.

NOT INVESTMENT ADVICE

The Presentation Materials are not investment or financial product advice (nor tax, accounting or legal advice) and are not intended to be used for the basis of making an investment decision. Recipients should obtain their own advice before making any investment decision.

SUMMARY INFORMATION

The Presentation Materials do not purport to be all inclusive or to contain all information about the Company or any of the assets, current or future, of the Company. The Presentation Materials contain summary information about the Company and its activities which is current as at the date of the Presentation Materials. The information in the Presentation Materials is of a general nature and does not purport to contain all the information which a prospective investor may require in evaluating a possible investment in the Company or that would be required in a prospectus or product disclosure statement or other offering document prepared in accordance with the requirements of Australian law or the laws of any other jurisdiction, including the United States of America. The Company does not undertake to provide any additional or updated information whether as a result of new information, future events or results or otherwise.

FORWARD LOOKING STATEMENTS

Certain statements contained in the Presentation Materials, including information as to the future financial or operating performance of the Company and its projects, are forward looking statements. Such forward looking statements:

- a) are necessarily based upon a number of estimates and assumptions that, while considered reasonable by the Company, are inherently subject to significant technical, business, economic, competitive, political; and social uncertainties and contingencies;
- b) involve known and unknown risks and uncertainties that could cause actual events or results to differ materially from estimated or anticipated events or results reflected in such forward looking statements; and
- c) may include, among other things, statements regarding estimates and assumptions in respect of prices, costs, results and capital expenditure, and are or may be based on assumptions and estimates related to future technical, economic, market, political, social and other conditions.

The Company disclaims any intent or obligation to publicly update any forward looking statements, whether as a result of new information, future events or results or otherwise. The words "believe", "expect", "anticipate", "indicate", "indicate", "contemplate", "target", "plan", "intends", "continue", "budget", "estimate", "may", "will", "schedule" and similar expressions identify forward looking statements. All forward looking statements contained in the Presentation Materials are qualified by the foregoing cautionary statements. Recipients are cautioned that forward looking statements are not guarantees of future performance and accordingly recipients are cautioned not to put undue reliance on forward looking statements due to the inherent uncertainty therein.

NO LIABILITY

The Company has prepared the Presentation Materials based on information available to it at the time of preparation. No representation or warranty, express or implied, is made as to the fairness, accuracy or completeness of the information, opinions and conclusions contained in the Presentation Materials. To the maximum extent permitted by law, the Company, its related bodies corporate (as that term is defined in the *Corporations Act 2001 (Commonwealth of Australia)*) and the officers, directors, employees, advisers and agents of those entities do not accept any responsibility or liability including, without limitation, any liability arising from fault or negligence on the part of any person, for any loss arising from the use of the Presentation Materials or its contents or otherwise arising in connection with it.

COMPETENT PERSONS STATEMENT

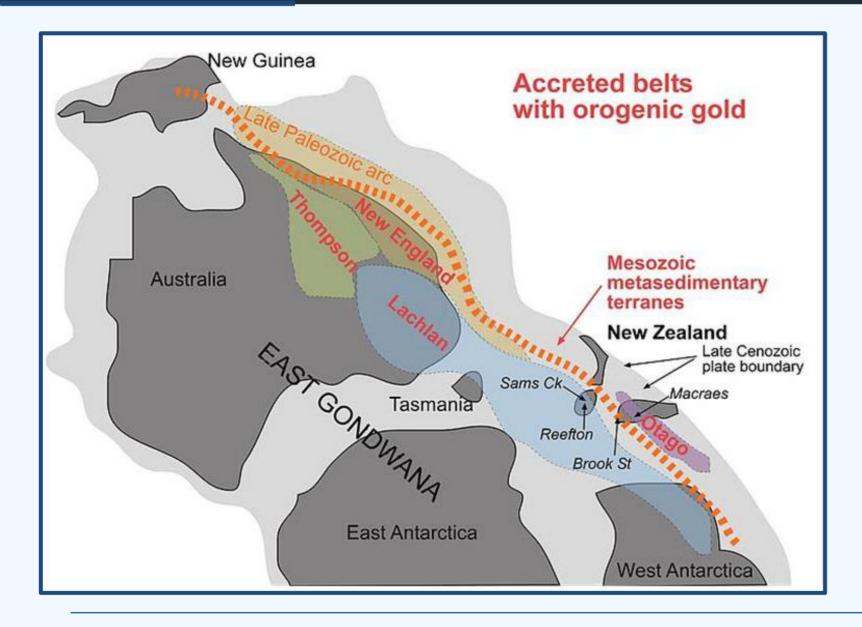
The information in this announcement that relates to exploration results, exploration targets and mineral reources is based on, and fairly represents, information and supporting documentation prepared by Mr Paul Angus, a competent person who is a member of the Australasian Institute of Mining and Metallurgy. Mr Angus has a minimum of five years' experience which is relevant to the style of mineralisation and type of deposit under consideration and to the activity which he is undertaking to qualify as a competent person as defined in the 2012 Edition of the Joint Ore Reserves Committee Australasian Code for Reporting of Exploration Results, Mineral Resources and Ore Reserves. Mr Angus is a related party of the Company, being the Technical Director, and holds securities in the Company. Mr Angus has consented to the inclusion in this announcement of the matters based on his information in the form and context in which it appears.

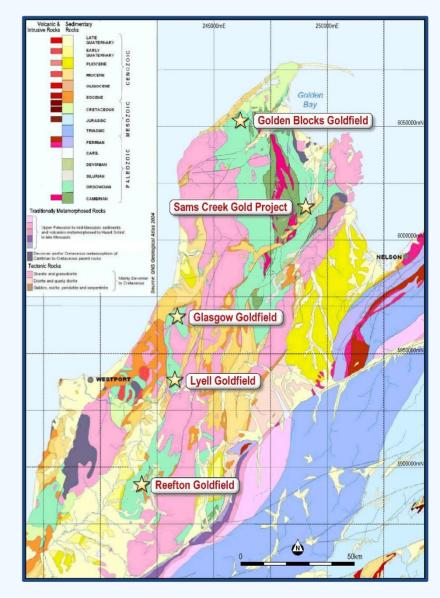
EXPLORATION TARGETS

The potential quantity and grade of the exploration targets included in the Presentation Material are conceptual in nature as there has been insufficient exploration to estimate a Mineral Resource and it is uncertain if further exploration will result in the estimation of a Mineral Resource. The Company refers to the announcements dated 19 August 2021, 23 September 2021 and 3 May 2022 where further information is set out in respect to the exploration targets.

Reefton Goldfield New Zealand – Originally part of the Lachlan Fold Belt







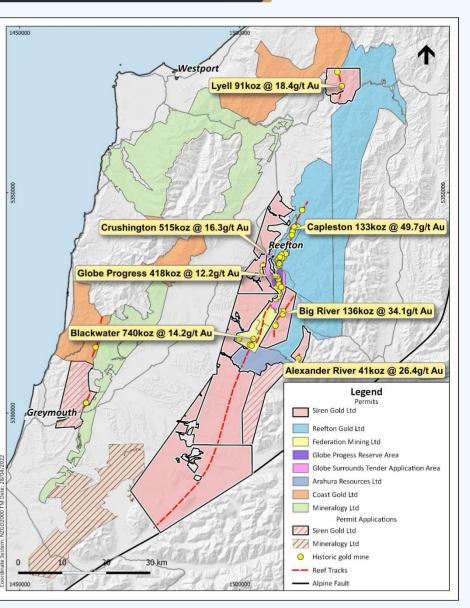
Comparison to Reefton and Victorian Goldfields



	Bendigo-Ballarat Zone			
Mineralisation Controls	Bendigo-Ballarat	Fosterville	Reefton Zone	
Age of Host Rocks		\bigcirc		
Host Rock Lithology				
Deformation style during Mineralisation	\bigcirc			
Ore Types				
Chemical Association				
Mineralised shoots		\bigcirc		
Depth of Mineralisation				
	Mesothermal	Epizonal	Epizonal	

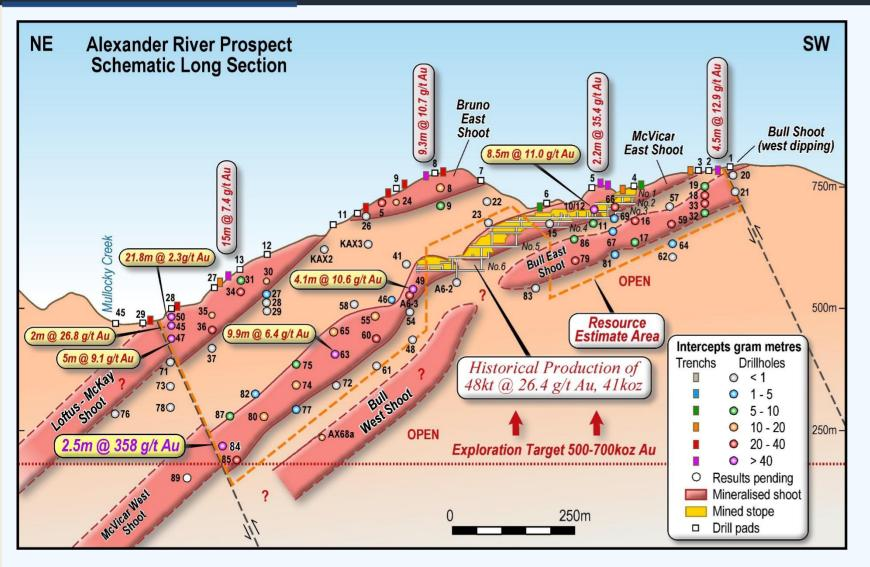
Reefton Goldfield, New Zealand – proven high grade mining district

- Underexplored high grade goldfield along a 35km structural corridor
- Historical underground gold production of 2Moz @ 16g/t Au, most mining ceased after WW11
- Siren Gold has a dominant 850km² tenement package with numerous historic high-grade gold mines.
 - Neighbour Reefton Goldfields Limited backed by Eric Sprott and Oliver Lennox-King.
 - Federation Mining Limited developing twin declines at Blackwater, backed by Australian Super.
- Increasing investment in the region, supportive Government and community.





Exploration Target – 500 to 700koz @ 5-7g/t Au



Note 1: The potential quantity and grade of this Exploration Target is conceptual in nature as there has been insufficient exploration to estimate a Mineral Resource and it is uncertain if further exploration will result in the estimation of a Mineral Resource.

Best drill holes:

- 2.5m @ 358g/t Au
- > 8.0m @ 11.0g/t Au
- > 3.0m @ 10.8g/t Au
- 2.0m @ 26.8g/t Au
- > 4.1m @ 10.6g/t Au
- > 5.0m @ 8.7g/t Au
- 2.1m @ 18.0g/t Au
- Exploration Target of 500-700koz @ 5-7g/t Au¹
- Targeting Maiden Resource Estimate in June 2022.
- Drilling continuing to test depth extensions (two diamond rigs)

SIREN G

AXDDH084 – McVicar West shoot 2.5m @ 358g/t Au

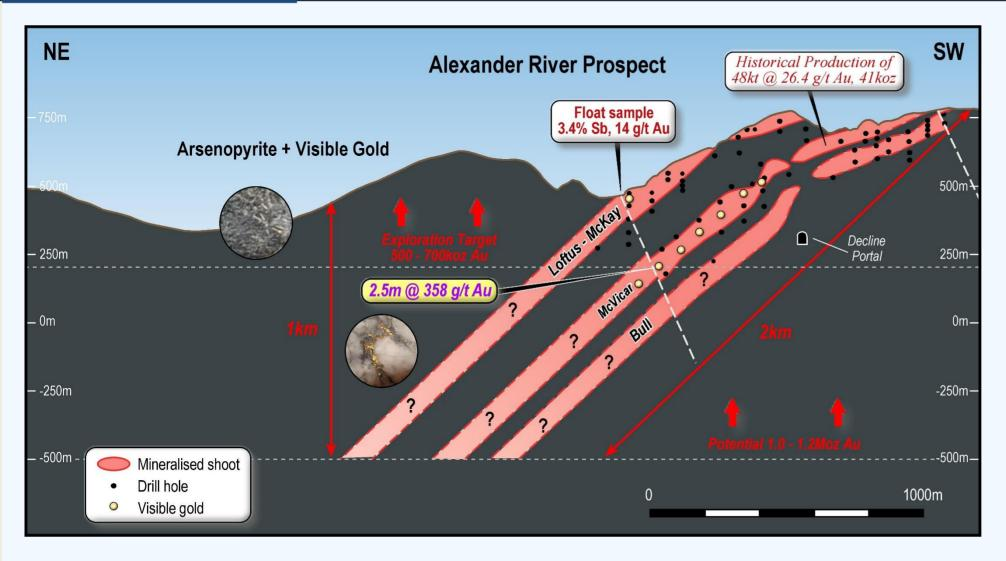




Siren Gold – Exploration Presentation www.sirengold.com.au

Potential Upside to 1.0 – 1.2Moz





- Potential for shoots extend to 2kms down plunge to -500mRL.
- At 2kms down plunge is only 1km vertically
- Access via a decline from 300mRL.
 - Mineralisation 500m above and 800m below the portal.
- Acicular arsenopyrite dominates, visible gold appears to be increasing with depth.

Note 1: The potential quantity and grade of this Exploration Target is conceptual in nature as there has been insufficient exploration to estimate a Mineral Resource and it is uncertain if further exploration will result in the estimation of a Mineral Resource.

Alexander River – Compared to Blackwater

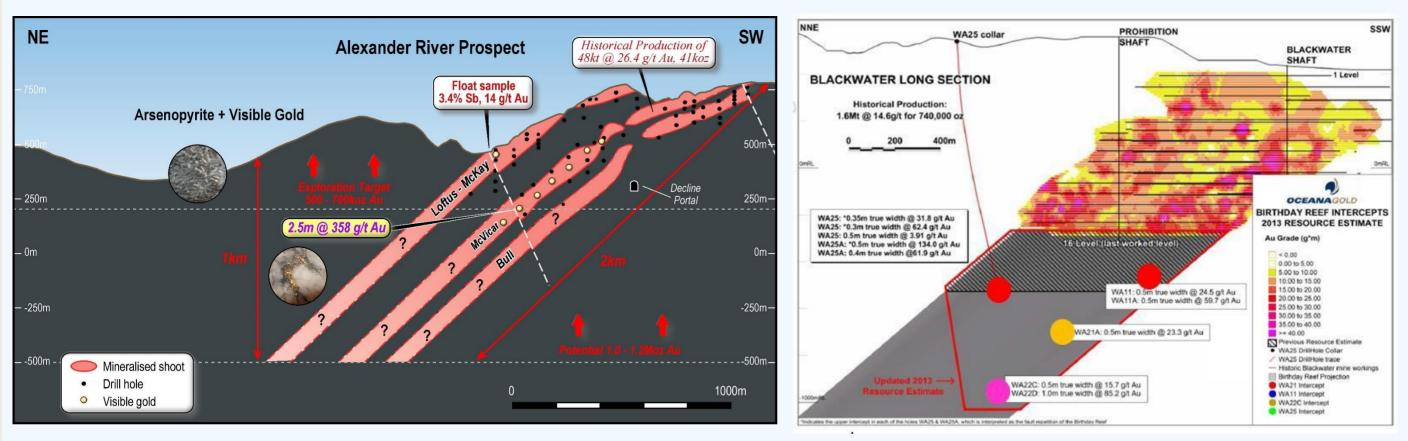


Alexander River

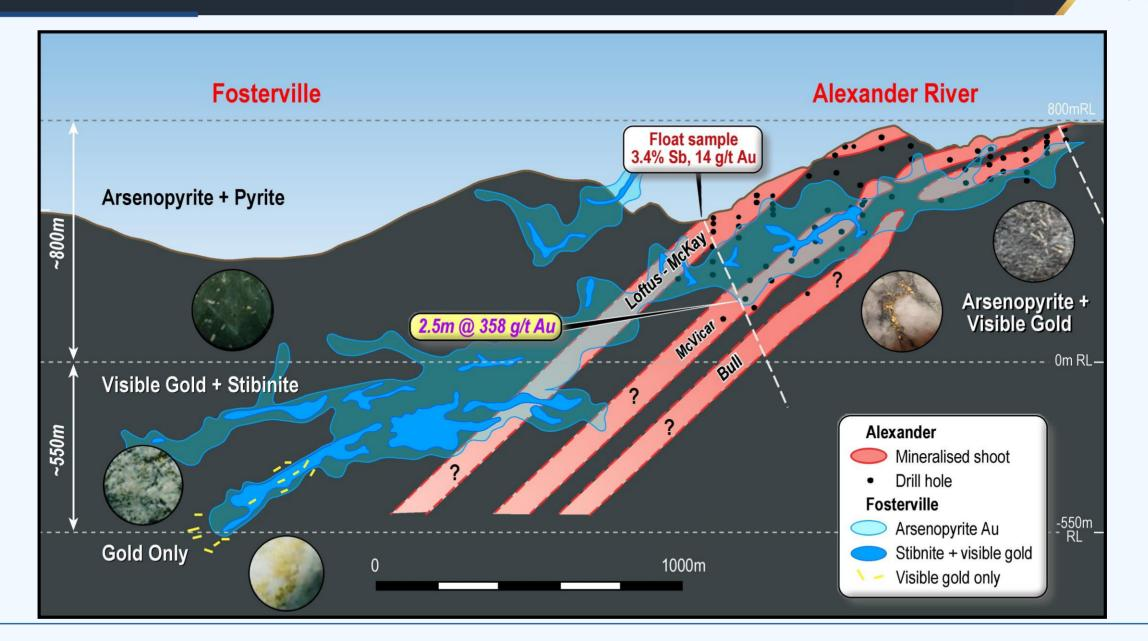
Exploration Target 500-700koz @ 5-7 g/t Au

Blackwater (Federation Mining)

Blackwater produced 740koz @ 14.2g/t Au with plans to produce an additional 700koz. (total -1.4Moz Au)



Alexander River compared to Fosterville



Siren Gold – Exploration Presentation www.sirengold.com.au

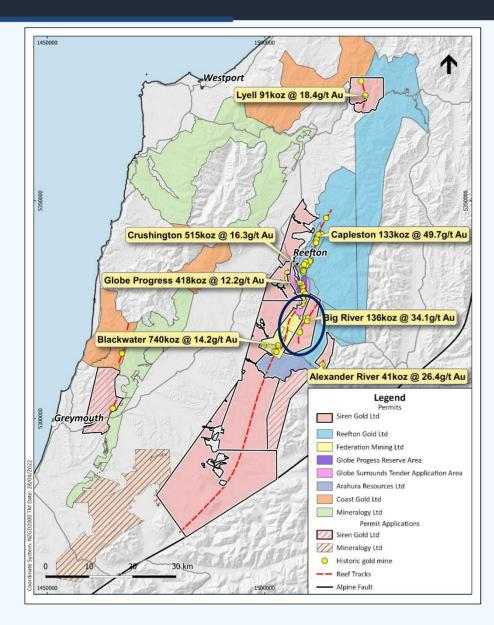
Big River – Stibnite Stockpile





Siren Gold – Exploration Presentation www.sirengold.com.au

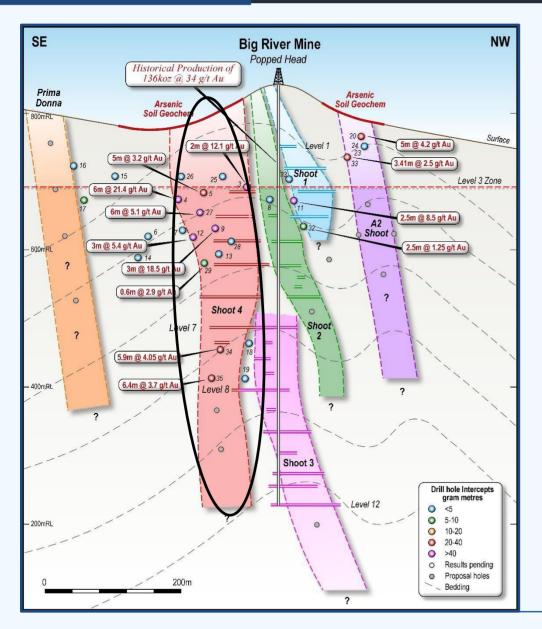
Big River – Historical production 34.1g/t Au, 136koz





- Historic Production 136koz @ 34.1g/t Au.
- Mined to 560m, 12 levels, closed in 1942 due to WWI
- Exploration Target of 100-125koz @ 7-9g/t Au. Only 1 of 6 shoots drilled to date.
- Contains massive Stibnite veins high grade gold
- Best drill holes:
 - 6m @ 21.4g/t Au
 - > 3m @ 18.5g/t Au
 - > 2m @ 12.1g/t Au
 - ➢ 6m @ 5.1g/t Au
 - ➢ 5m @ 4.2g/t Au
- 4km strike extension with 3 small mines and strong soil geochemistry

Big River – Historical production 34.1g/t Au, 136koz

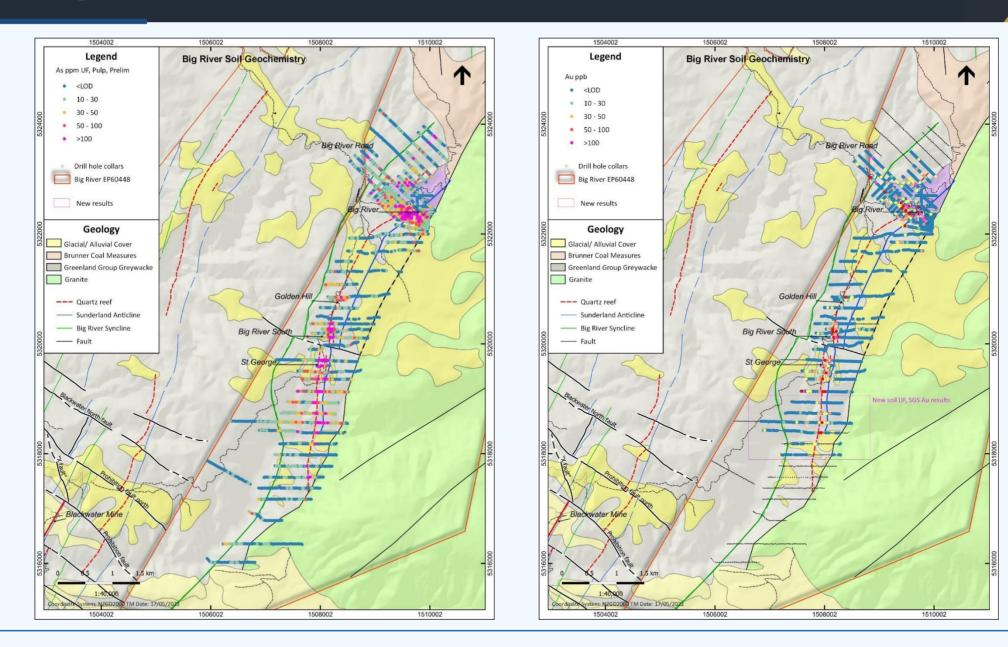




- Historic Production 136koz @ 34.1g/t Au.
- Mined to 560m, 12 levels, closed in 1942 due to WWI
- Exploration Target of 100-125koz @ 7-9g/t Au. Only 1 of 6 shoots drilled to date.
- Contains massive Stibnite veins high grade gold
 - Best drill holes:
 - 6m @ 21.4g/t Au
 - > 3m @ 18.5g/t Au
 - > 2m @ 12.1g/t Au
 - ➢ 6m @ 5.1g/t Au
 - ≻ 5m @ 4.2g/tAu
- 4km strike extension with 3 small mines and strong soil geochemistry

St George – 4km+ Mineralised Zone



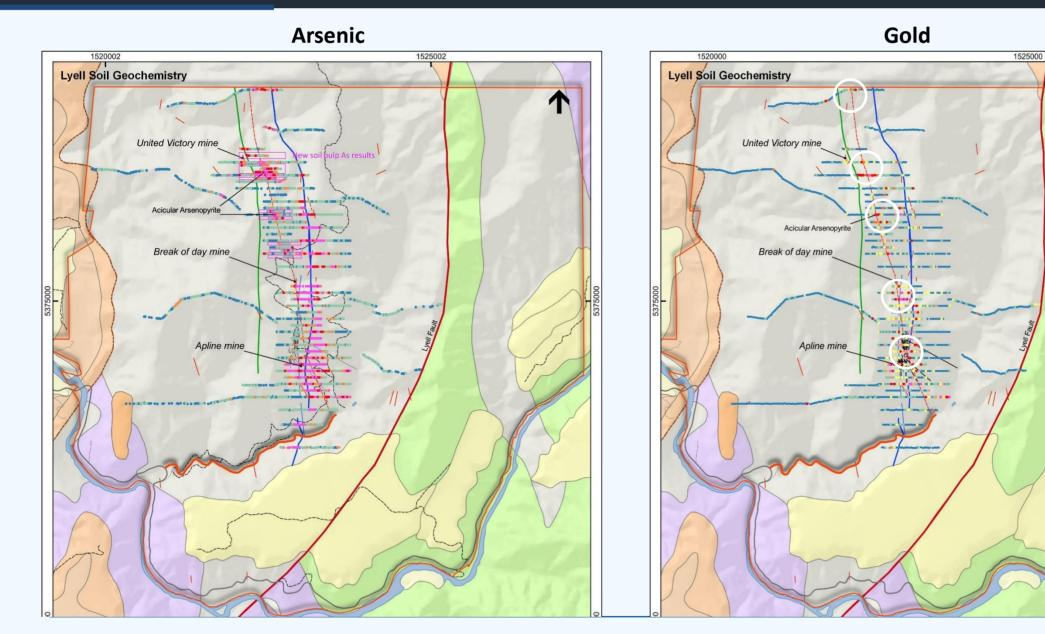


Siren Gold – Exploration Presentation www.sirengold.com.au

Lyell – 5km Mineralised Zone



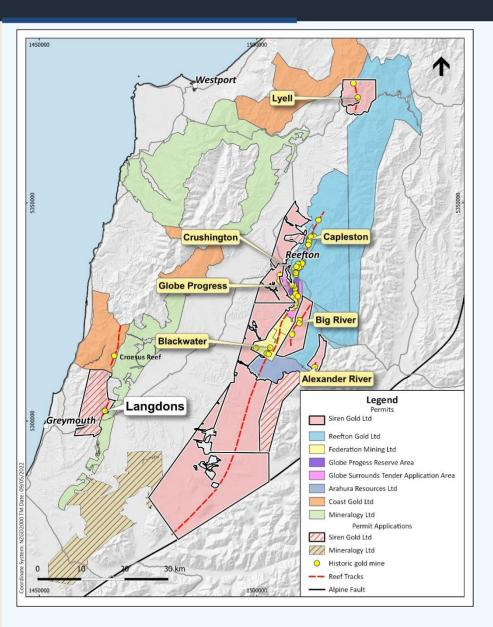
个



Siren Gold – Exploration Presentation www.sirengold.com.au

Langdons – New permit application





- The Langdons area contains a number of high-grade Au-Sb reefs ranging from 0.6 to 2.7m wide that were mined with a recovered grade of 60g/t Au. Early reported grades were up to 2,610g/t Au and 1,120g/t Ag.
- Only one hole has been drilled in the area to date (in 1936) and it intersected the Victory Reef (1m @ 30g/t).
- Thin quartz veinlets with **stringers of stibnite** were also found at Langdons Reef and were reported to return "**no less than two ounces of gold**". Gold and arsenopyrite were also found in the wall rock, suggesting a similar As-Au relationship to that observed at Siren's Alexander River Project.
- Anomalous gold, stibnite and arsenic soil geochemistry have been found over a strike length of 500m to date.

Siren Gold Reefton Summary





- Alexander Exploration Target of 500-700koz @ 5-7g/t Au¹
- 2 drill rigs drilling continuously
- Maiden Resource being estimated
- Big River Exploration Target of 100-125koz @ 7-9g/t Au¹ and upside potential of 250 to 500koz.
 - > 1 drill rigs drilling continuously
 - Maiden Resource potential early 2023
- Combined Exploration Target of 600koz 800koz
- Huge potential for significant new discoveries at Lyell, St George within the Reefton Goldfield tenement package

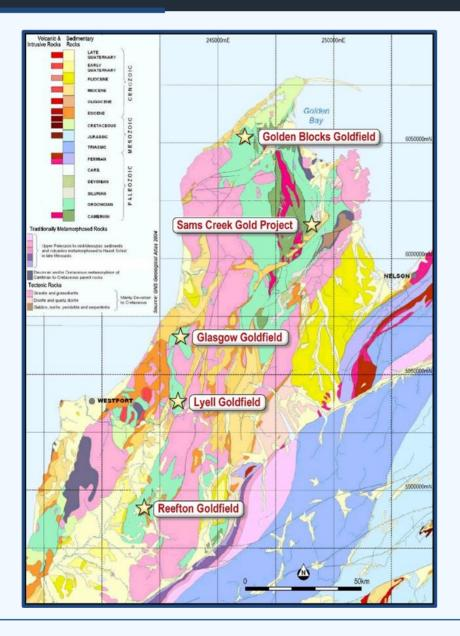
Note 1: The potential quantity and grade of this Exploration Target is conceptual in nature as there has been insufficient exploration to estimate a Mineral Resource and it is uncertain if further exploration will result in the estimation of a Mineral Resource

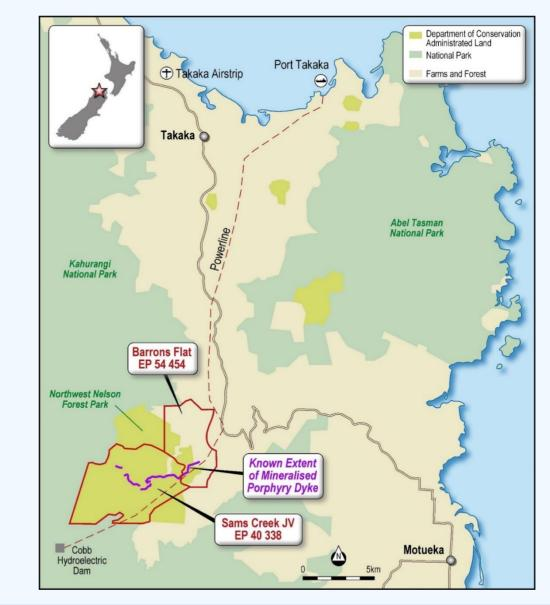
SIRENGOLD

Sams Creek, New Zealand

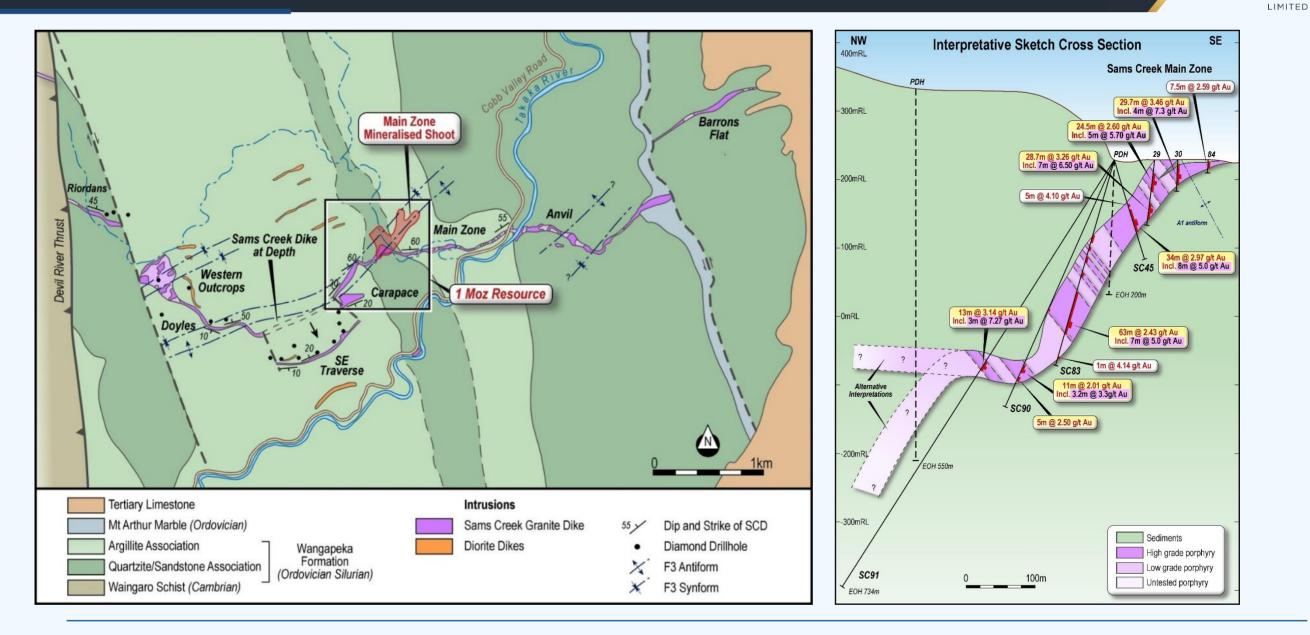
Sams Creek Tenements







Sams Creek, New Zealand – 7km long mineralised dyke

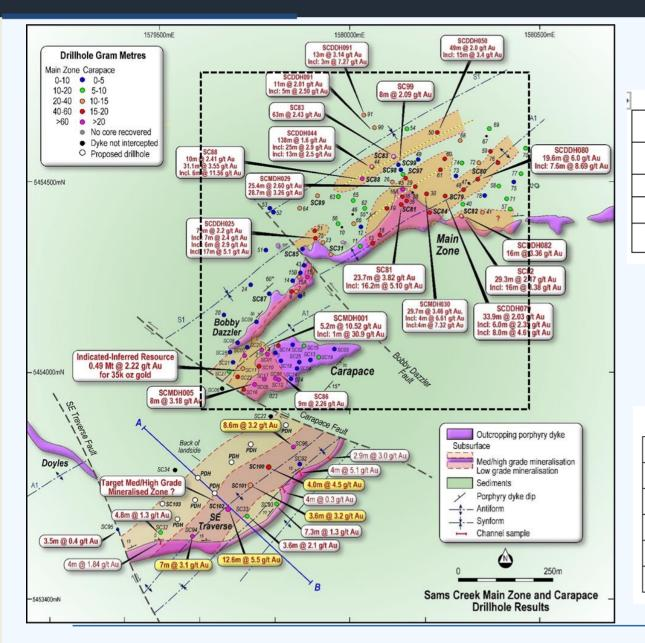


Siren Gold – Exploration Presentation www.sirengold.com.au

SIRENGOLD

Sams Creek-SE Traverse to Main Zone





Main Zone & Carapace

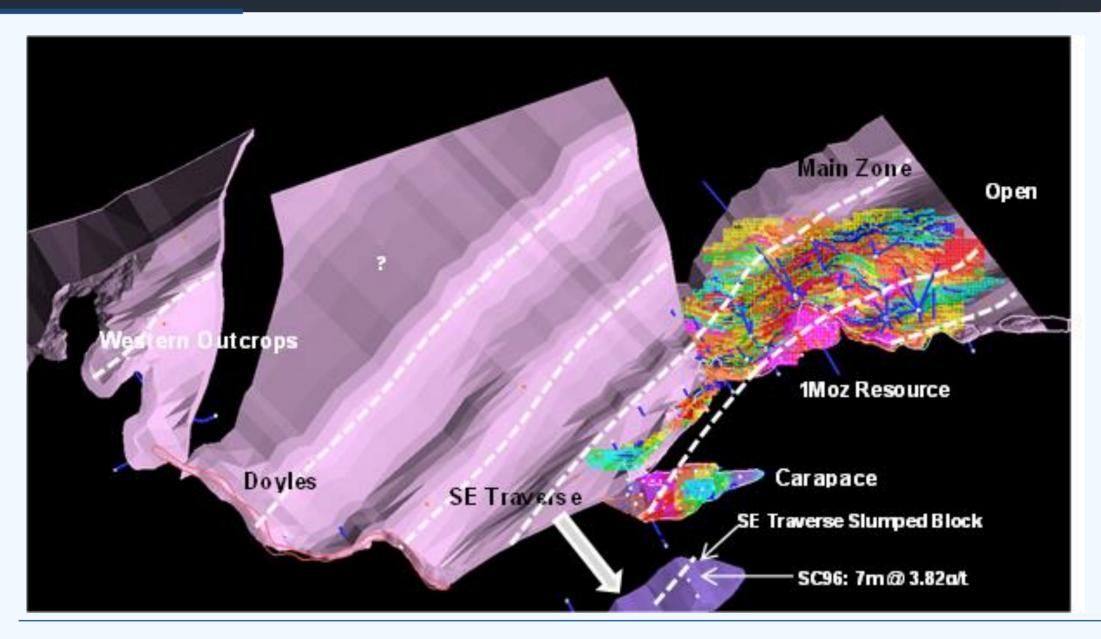
Table 1. 2013 Resource estimate at a 1.5g/t cut-off.				
2013 Sams Creek Mineral Resource Estimate				
Category	Tonnes (Mt)	Grade (g/t Au)	Contained Gold (koz)	
Indicated	5.0	2.48	402	
Inferred	2.5	2.33	187	
Total	7.5	2.43	588	

SE Traverse

Table 2. SE Traverse significant drill hole intersections.				
Hole ID	From (m)	To (m)	Interval (m)	Gold (g/t)
SCDDH094	7.7	14.7	7.0	3.1
SCDDH096	39.8	48.8	8.6	3.2
SCDDH100	53.5	57.5	4.0	4.5
SCDDH101	43.9	47.5	3.6	3.2
SCDDH102	13.4	26.0	12.6	5.5

Siren Gold – Exploration Presentation www.sirengold.com.au

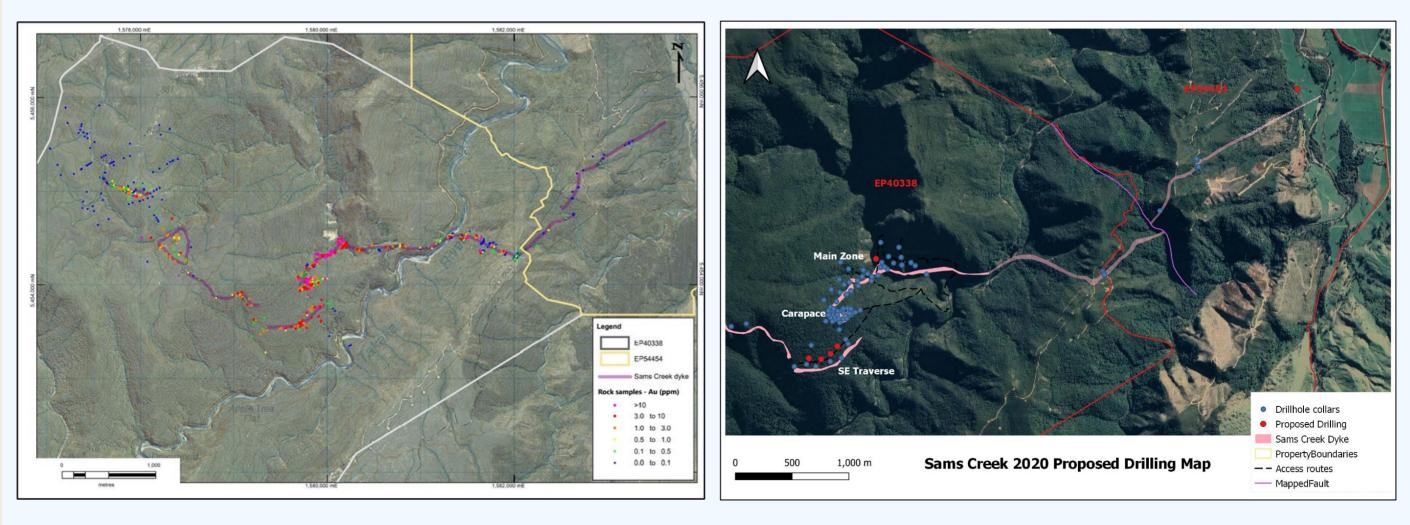
Sams Creek - Wireframe and Resource block model



Siren Gold – Exploration Presentation www.sirengold.com.au

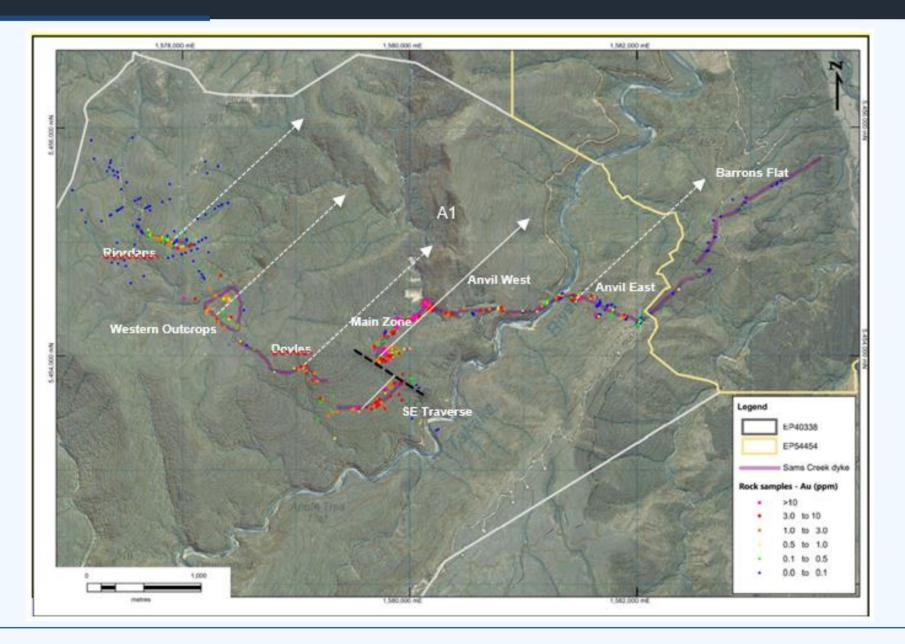
Sams Creek, 7km long dyke rock chips & drillholes





Sams Creek - Potential mineralised NE fold hinges





Siren Gold – Exploration Presentation www.sirengold.com.au

Exploration Targets - Pathway to multi-million ounces





Siren Gold – Exploration Presentation www.sirengold.com.au

Note 1: The potential quantity and grade of this **Exploration Target** is conceptual in nature as there has been insufficient exploration to estimate a Mineral Resource and it is uncertain if further exploration will result in the estimation of a Mineral Resource.

Exploration Targets - Pathway to multi-million ounces



Project	Current	Exploration Target		
		Au (g/t)	Koz	Notes
Sams creek	Main Zone	2.4	588	1
	SE Traverse	3.0	125	2
	Total	2.5	713	
	Alexander	5.5	500	3
Reefton	Big River	7.0	100	4
	Total	5.8	600	
Total	•	4.0	1313	
Project	12 Months	Exploration Target		
Project		Au (g/t)	Koz	Notes
	Main Zone	3.0	500	5
Como orosk	SE Traverse	3.0	100	2
Sams creek	Doyles	3.0	200	6
	Total	3.0	800	
	Alexander	5.5	700	7
Reefton	Big River	6.0	400	8
	Total	5.7	1100	
Total	•	4.6	1900	
Project	24 months	Exploration Target		
Project	24 monuns	Au (g/t)	Koz	Notes
	Main Zone	3.0	600	9
Sams creek	SE Traverse	3.0	100	2
Junio Creek	Based	3.0	400	10
	Total	3.0	1100	
Reefton	Alexander	6.0	900	11
	Big River	6.0	500	12
	Lyell	5.0	200	13
	Total	5.9	1600	
Total		4.7	2700	

	Notes
1	Existing JORC resource completed by Golder 2013 - see Siren press release 3 June 2022.
2	Based on existing drill holes average that average 7m @ $4.1g/t$ over 600m strike and 100m dip (see Siren press reelase 3 June 2022). At a density of $2.6m3 = 1.1Mt$ @ $4.1g/t = 145koz$, Rounded down to $3g/t$ and $125koz$.
3	Exploration Target 500-700koz @ 5-7g/t Au announced in Siren press release 19 August 2021. 500koz @ 5.5g/t used.
4	Exploration Target 100-125koz @ 7-9g/t Au bannounced in Siren press release 23 September 2021. 100koz @ 7g/t used.
5	Based on new Main Zone model with tighter search to increase grade but reduced ounces.
6	Based on drilling an interpreted fold hinge at Doyles based on surface mapping and elevated rock chip samples, and drilling im the Main Zone- see press Siren release dated 3 June 2022. Exploration Target based on 1km long fold hinge down to the Main Zone with similar grade to SE Traverse fold hinge (see note 2). Based on a 1km strike @ $4.1g/t = 240$ koz. Rounded down to 3g/t and 200koz.
7	Exploration Target 500 -700koz @ 5-7g/t Au announced in Siren press release 19 August 2021 700koz @ 5.5g/t used with additional deeper drilling.
8	Exploration Target based on all 6 shoots drilled down to 500m below surface see press release dated 23 September 2021.
9	Main Zone extend down plunge with ET increased from 500 (Note 5) to 600koz
10	Based on drilling a second interpreted fold hinge at Doyles, see press Siren release dated 3 June 2022. Exploration Target based on 1km long fold hinge with similar grade to SE Traverse fold hinge (see Note 2). Based on a 1km strike @ $4.1g/t = 240$ koz. Rounded down to 3g/t and 200koz. for a total of 400koz.
11	Based on extending the Alexander shoots a further 200m down plunge to to -700mRL. This is a similar depth to the Blackwater shoot drilled to date see press release dated 03 May 2022.
12	Big River shoots extended to 700m below surface.
13	Lyell Explortaion Target is based on its similarities with Alexander River ie 3km long Au and As soil anomally with disseminated acicular arsenopyrite mineralisation and rock chip samples up to 9g/t Au see press release dated 28 April 2022. The Alpine United mine with historic production of 80koz @ 16g/t was located on the soil anamallly.

Siren Gold – Exploration Presentation www.sirengold.com.au

Note 1: The potential quantity and grade of this **Exploration Target** is conceptual in nature as there has been insufficient exploration to estimate a Mineral Resource and it is uncertain if further exploration will result in the estimation of a Mineral Resource.

SIRENGOLD

Paul Angus | Technical Director

T: + 61 (8) 6458 4200 E: pangus@sirengold.com.au W: sirengold.com.au

ASX CODE: SNG