

# Corporate Presentation

February 2024





### Disclaimer and Forward-looking Statements



These presentation materials and the accompanying verbal presentation (together, the Presentation Materials) have been prepared by Siren Gold Limited ACN 619 211 826 (Company).

These Presentation Materials are for information purposes only. The Presentation Materials do not comprise a prospectus, product disclosure statement or other offering document under Australian law (and will not be lodged with the Australian Securities and Investments Commission) or any other law. The Presentation Materials also do not constitute or form part of any invitation, offer for sale or subscription or any solicitation for any offer to buy or subscribe for any securities nor shall they or any part of them form the basis of or be relied upon in connection therewith or act as any inducement to enter any contract or commitment with respect to securities. These Presentation Materials do not constitute an offer to sell or a solicitation to buy, securities in the United States of America.

The Presentation Materials are not investment or financial product advice (nor tax, accounting, or legal advice) and are not intended to be used for the basis of making an investment decision. Recipients should obtain their own advice before making any investment decision.

Certain statements contained in the Presentation Materials, including information as to the future financial or operating performance of the Company and its projects, are forward looking statements. Such forward looking statements: a) are necessarily based upon several estimates and assumptions that, while considered reasonable by the Company, are inherently subject to significant technical, business, economic, competitive, political; and social uncertainties and contingencies; b) involve known and unknown risks and uncertainties that could cause actual events or results to differ materially from estimated or anticipated events or results reflected in such forward-looking statements; and c) may include, among other things, statements regarding estimates and assumptions in respect of prices, costs, results and capital expenditure, and are or may be based on assumptions and estimates related to future technical, economic, market, political, social and other conditions. The Company disclaims any intent or obligation to publicly update any forward-looking statements, whether as a result of new information, future events or results or otherwise. The words "believe", "expect", "anticipate", "indicate", "contemplate", "target", "plan", "intends", "continue", "budget", "estimate", "may", "will", "schedule" and similar expressions identify forward looking statements. All forward looking statements contained in the Presentation Materials are qualified by the foregoing cautionary statements. Recipients are cautioned that forward looking statements are not guarantees of future performance and accordingly recipients are cautioned not to put undue reliance on forward looking statements due to the inherent uncertainty therein.

The Company has prepared the Presentation Materials based on information available to it at the time of preparation. No representation or warranty, express or implied, is made as to the fairness, accuracy or completeness of the information, opinions and conclusions contained in the Presentation Materials. To the maximum extent permitted by law, the Company, its related bodies corporate (as that term is defined in the Corporations Act 2001 (Commonwealth of Australia)) and the officers, directors, employees, advisers and agents of those entities do not accept any responsibility or liability including, without limitation, any liability arising from fault or negligence on the part of any person, for any loss arising from the use of the Presentation Materials or its contents or otherwise arising in connection with it.

#### COMPETENT PERSONS STATEMENT

The information contained in this report relating to exploration results, exploration targets and mineral resources has been previously reported by the Company; Significant New Drill Target at Sams Creek 22 Jan 24; Bonanza Gold and Antimony Grades Confirmed at Langdons 17 Jan 24; Siren intersects significant mineralization at Bonanza East – 14 November 2023; Siren increases resource to 1.3Moz AuEq – 21 August 2023; Drilling at Auld Creek continues to intersect a broad mineralised zone – 19 Jul 2023; Pigh-grade visible gold in quartz reef at Big River South – 12 July 2023; Ionic Leach trial successfully detects mineralisation 500m below surface at Sams Creek – 22 June 2023; Second hole at Auld Creek Intersects Broad Mineralised Zone – 8 Jun 2023; Trenching results extend mineralisation trend at Lyell to 1km – 1 June 2023; Siren's Global Resource increases to 1.2Moz – 11 May 2023; First hole at Auld Creek intersected 20.8m @ 12.0g/t AuEq – 8 May 2023; Big River Maidaden Mineral Resource increases Siren to 1.1Moz – 20 April 2023; Broad mineralisation evident from Sirens first drillhole at Auld Creek – 11 April 2023; High-grade Gold at United Victory Reef – 1.yell – 7 March 2023; Drilling to Commence at Auld Creek – 6 March 2023; First hole at Auld Creek – 14 April 2023; Broad mineralisation evident from Sirens first drillhole at Auld Creek – 14 April 2023; Broad mineralisation evident from Sirens first drillhole at Auld Creek – 12 April 2023; Broad mineralisation evident from Sirens first drillhole at Auld Creek – 14 April 2023; Broad mineralisation evident from Sirens first drillhole at Auld Creek – 12 April 2023; Broad mineralisation evident from Sirens first drillhole at Auld Creek – 14 April 2023; Broad mineralisation evident from Sirens first drillhole at Auld Creek – 14 April 2023; Broad mineralisation evident from Sirens first drillhole at Auld Creek – 14 April 2023; Broad mineralisation at Broad Resource Reso

### **Key Highlights**



#### **Reefton Goldfield**

- Reefton is a large historic NZ goldfield with previous gold production totalling 11 Moz from alluvial, open cut and 85 historic underground mines.
- Siren has assembled a dominant ~825km² tenement package across the Reefton Goldfield
- Siren's current MRE of **511koz** @ **3.4g/t AuEq** (inclusive of high-grade antimony mineralisation)

#### Sams Creek

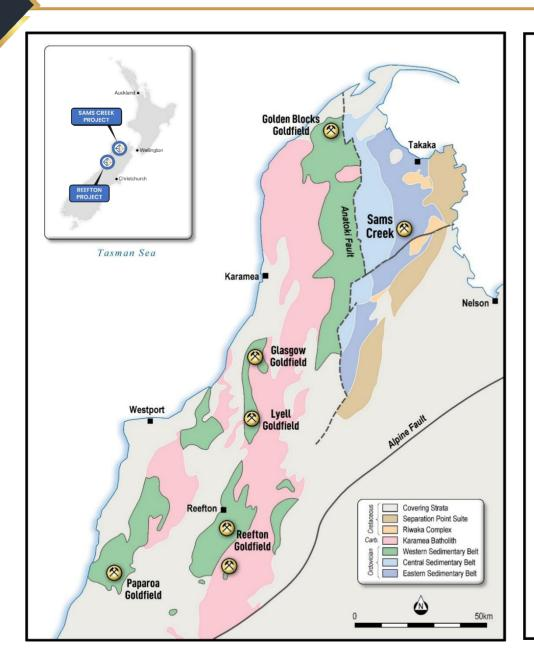
- Sams Creek porphyry dyke 7kms long & 50m wide, open at depth, outstanding exploration potential
- Sams Creek MRE of 824koz @ 2.8g/t Au

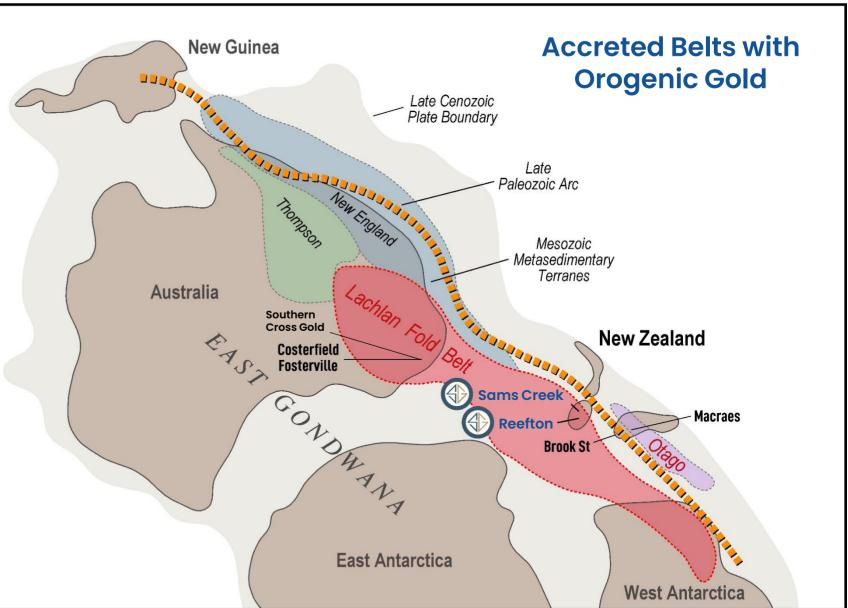
Siren's current Global Resource 1.3Moz @ 3.3g/t AuEq



## Reefton & Sams Creek: Originally Part of the Lachlan Fold Belt







## Reefton: Prolific Gold Belt Attracting Significant Attention



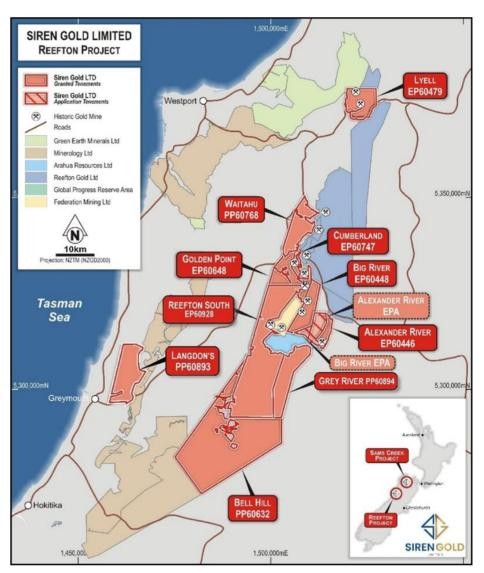
Siren Gold has assembled a dominant ~825km² tenement package – neighbours include:

- Reefton Gold private company backed by Eric Sprott and Oliver Lennox-King
- Federation Mining developing the fully permitted Blackwater mine restart (backed by Australian Super A\$100M and the NZ Government through A\$7M loan)<sup>1</sup>

Reefton is a large **mining community** with **strong** support for mining from local and regional authorities.

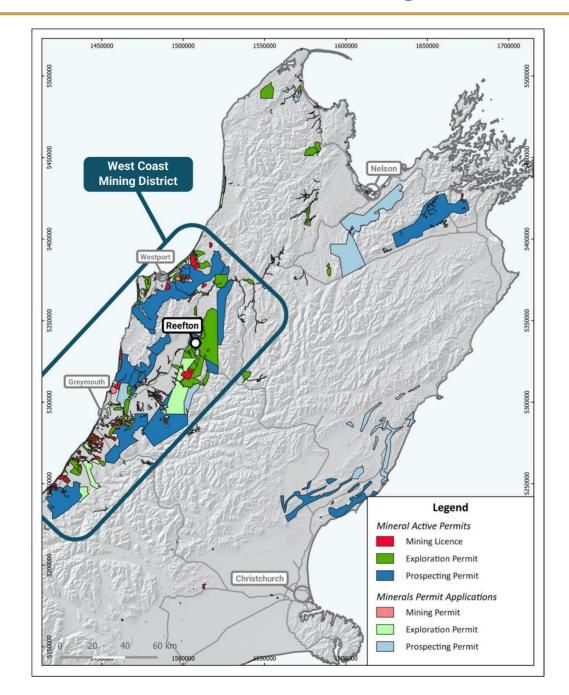
Positive **policy direction** from the **New Zealand Govt** with key agreements to **strengthen mining** & regional development.

The Hon Shane Jones, Minister for Resources, has expressed strong support for **mining** & **critical mineral extraction** in NZ.



### **Reefton: West Coast Mining District**





#### **West Coast Mining District contains:**

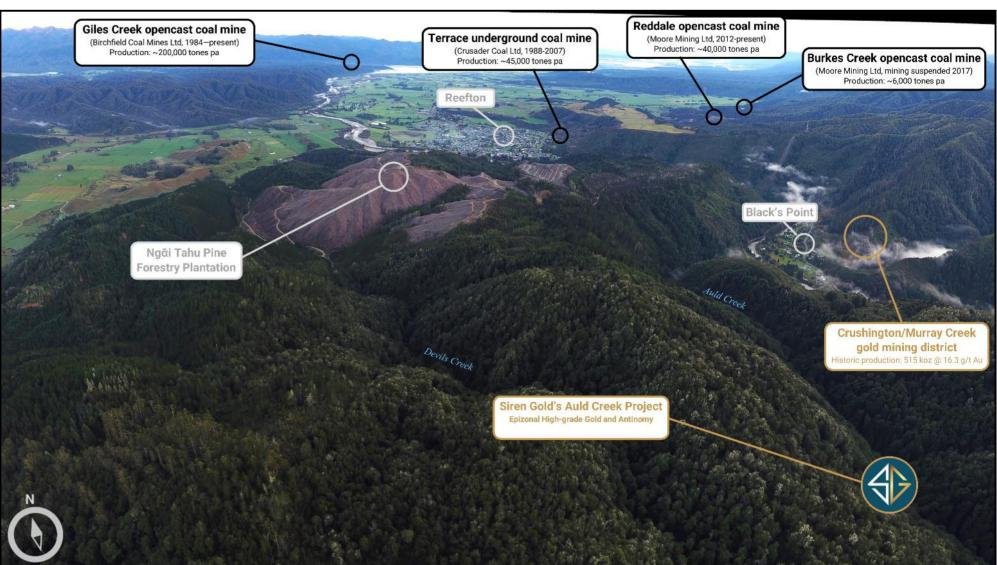
- 100 Mining permits.
- 55 Exploration permits.
- 11 Prospecting permits.
- Principally for Gold, Metallurgical Coal, Antimony, Ilmenite (titanium), garnet and Rare Earth Elements.
- 11Moz of gold produced (alluvial and hard rock) worth NZ\$36b in todays price (NZ\$3,300 oz).
- 53Mt of metallurgical coal since 1989 worth NZ\$26b at todays price (NZ\$494/t).

### **Reefton: 18 Mines within 20kms of Auld Creek**



#### Reefton Aerial View





### New Zealand: Mining in the Spotlight



#### Pugh meets miner

West Coast-Tasman MP Maureen Pugh has echoed Prime Minister Christopher Luxon's line that "New Zealand is open for business" following a meeting in Greymouth earlier this week with the executive chairman of Siren Gold, the Australian listed mining company with long-term plans to mine for gold near Reefton, Siren is looking to float an operation on the sharemarket which would employ up to 300 people. "Naturally, Siren Gold was keen to know the current Government's position on investment and long-term planning and I was pleased to be able to share some of the assurances I gained from my pre-Christmas meeting with Regional Development and Resources Minister Shane Jones," Mrs Pugh said. "In fact, the entire West Coast-Tasman region is 'open for business' and is really well placed to play its part in the economic growth that is needed." New Zealand needed urgent economic growth so it could pay down debt, she said. Mrs Pugh hinted at an emphasis being placed on gaining added value from major investments being made in the regions: "At this early stage I am able to say that our focus is on retaining the economic benefits within New Zealand and adding value to the regions, that is, benefits that extend well beyond just the regular wage packets that would be created".



From left: A crew installs services in a tunnel, a water treatment tank inspection, gold in a diamond drill core. Photos: supplied

# Federation buying Reefton mine

#### Lee Scanlon

Australian-based Federation Mining is buying the Snowy River Gold Mine near Reefton where it has been proving the gold resource for three years.

Federation has had an option to buy Snowy River - formerly Blackwater Mine - since its predecessor. Tasman Mining, signed a project deed with OceanaGold in 2018.

Federation announced today it had agreed to exercise the option.

Certain conditions and regulatory approvals must be met before settlement. the statement said. These included the transfer of permits and consents and overseas investment office endorse-

Two months ago Federation sold its shareholding in ASX-listed Orecorp for \$26 million. Federation said the cash covered operating costs for the first half of this year.

wide variety of additional funding opportunities to assist in the purchase of is due to start in the second half of this the asset and construction of the processing plant. These funding options include private equity, debt and streaming along with merger and acquisition."

Federation is seeking to raise over \$100m to cover buying the mine, the process plant build and ongoing operational costs.

Federation managing director Mark Le Messurier said the company was excited to take the next step of buying the

"This is a project which will bring many benefits to not just our company but also our local community and the West Coast.

A leading consultant was managing a pre-feasibility study which was set to be completed by April, he said

The mine currently employs 60 staff. Another 100-plus jobs are expected in ferred resource of 695,000 ounces.

"Federation is currently pursuing a the construction and operation phases.

Construction of the processing plant year, take about nine months and cost about \$60m. Production is expected to vears. start early next year.

The plant will process 300,000 tonnes of mined rock a year, producing around 70,000 ounces of gold which will be melted down to bars.

\$100m at Snowy River over the last to buy. three years.

tunnels since the first cut in December vincial Growth Fund. 2020 and completed over 15,000 metres of diamond drilling. Drilling results have been consistent with the historic mining immediately above the drill

Federation plans to have an estimate for the gold resource by the end of collapsed March. OceanaGold established an in-

Historic mining produced 700,000 ounces over 40 years of operation. Federation expects to produce a similar amount over the mine life of about 10

The 2018 deal with OceanaGold provided Tasman Mining with US\$5m seed funding for 18 months and gave Tasman the exclusive right to buy the mine from OceanaGold. Tasman had to Federation has spent more than pay back the seed funding if it decided

In December 2019 Tasman received a The company has developed 9km of \$15m loan from the Government's Pro-

The mine goes beneath Department of Conservation land and does not disturb the surface. It is about 700m below the old Waiuta township.

Blackwater operated from 1908 until 1951. It was abandoned after a shaft

#### New Zealand 'on the precipice' of a new gold rush

- January 27, 2024 The Press Te Matitka

#### **New Zealand gold** discoveries worth billions of dollars

- January 27, 2024 The Press Te Matika

#### 'Govt keen to see more activity in mining sector' -**Shane Jones**

- 12 January 2024, RNZ



### **New Zealand: Clear Permitting Process**





#### NZ Petroleum & Minerals

Under the Crown Minerals Act 1991 NZ Petroleum & Minerals is responsible for issuing exploration and mining permits



#### Landowners

Government managed as exploration areas are crown leasehold land, and primarily managed through the Department of Conservation (DoC)



#### Community

Under the Resource Management Act 1991, district councils (Buller, Grey & Tasman District Councils) are responsible for resource consents for mining

#### **Recent Local Precedents**

- Federation Mining Blackwater UG mining operations & gold production within ~12 months
- Westland Mineral Sands Nine Mile open cut operation (granted in 2022)

- Siren has granted access permits for all ongoing exploration purposes
- Mining activities approved by Department of Conservation (DoC)

- Recent meetings by Siren have demonstrated strong support for responsible mining on the West Coast of N7
- Significant long-term economic benefits to local communities

#### **Positive Catalysts**

 Change in Government positive for mining in NZ  High-grade underground mining operations with minimal surface disturbance  Reefton including the West Coast District is a well established mining community

No obstacles to building mines in New Zealand



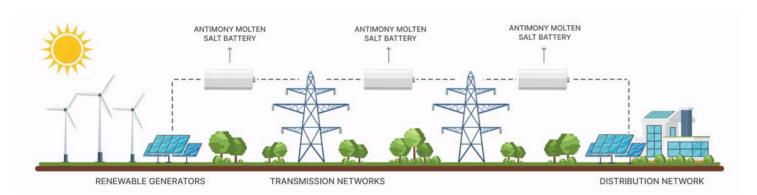
## Reefton: Critical Mineral Potential - Antimony (Sb)



## Antimony is extracted from Stibnite, and usually occurs in association with gold.

- Antimony is critical to the world's supply of semi-conductors, solar panels, wind turbines and is becoming very important to the EV & energy storage industries.
- Antimony is a critical element in lithium-ion batteries and next generation liquid metal batteries.
- China and Russia combined produce approximately 82% of current world production, Australia produces ~5%.
- US Defence Dept predicting huge requirement for antimony

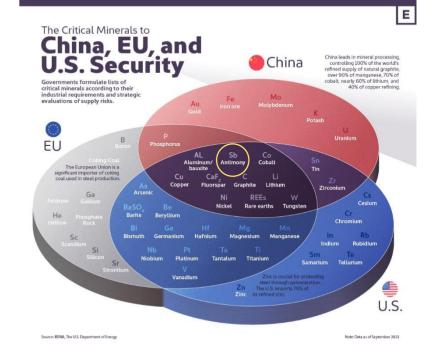
#### Potential for supply shortages & price shocks in the coming years.
















### Reefton: High-Grade Gold & Antimony Mineralisation









#### **High-Grade Matters**

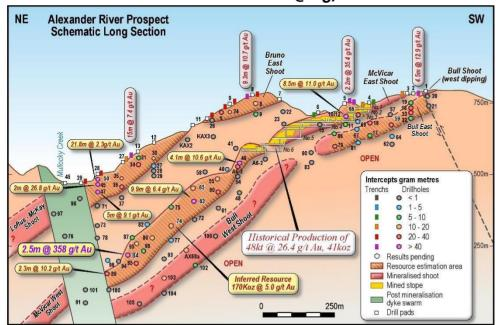
- Underground mining has a reduced surface signature
- High-grade underground mining operations (with access to hydropower) typically have a lower carbon footprint
- High-grade projects are increasingly scarce and remain attractive M&A targets worldwide



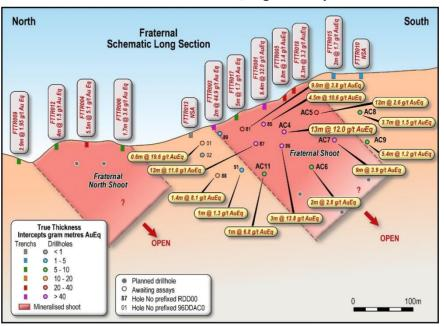
## **Reefton: High-Grade Projects**



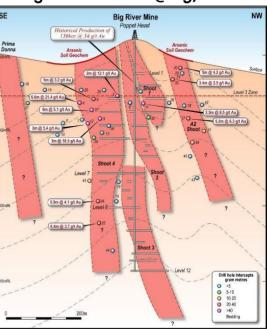
#### Alexander River -170koz @ 5q/t Au



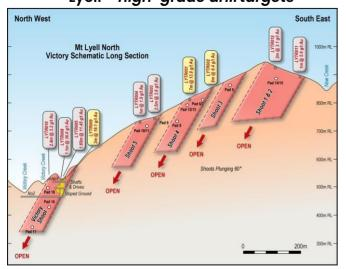
Auld Creek - 132koz @ 7g/t AuEg



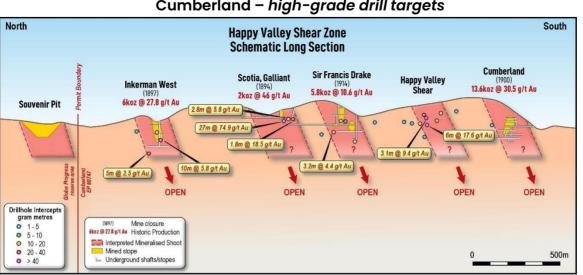
Big River - 100koz @ 4g/t Au



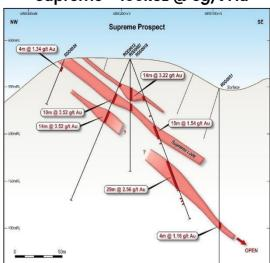
Lyell - high-grade drill targets



Cumberland - high-grade drill targets



Supreme - 100koz @ 3g/t Au



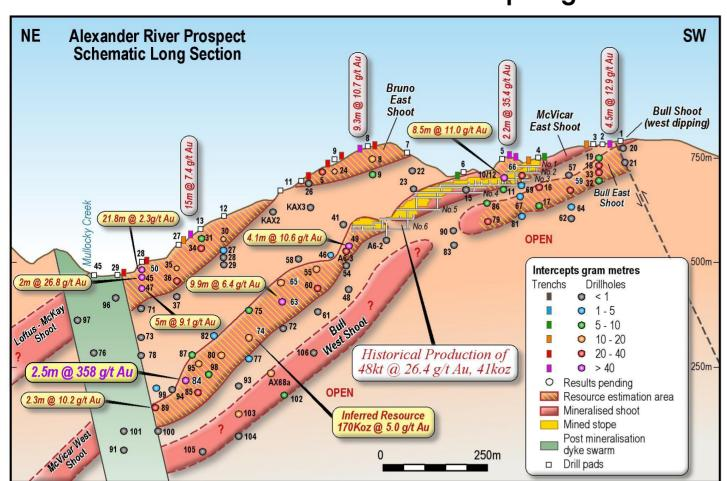


## Reefton: Alexander River MRE 170koz @ 5.0g/t Au

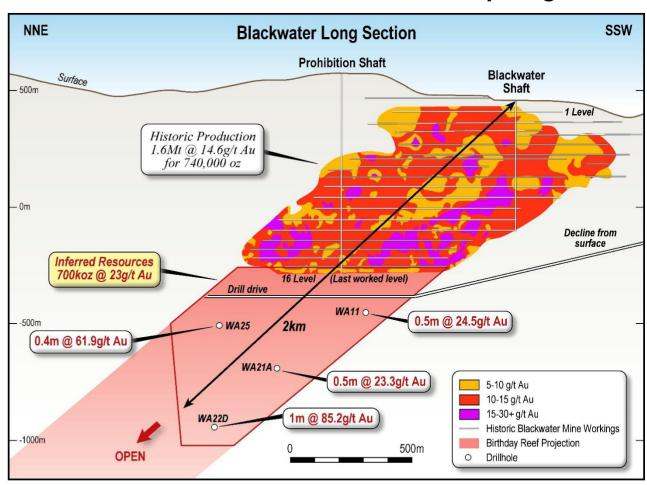


#### Sirens Alexander River

Shoot extends for +1.3kms down plunge



# Federations Snowy River Mine Development Shoot extends for +2.0kms down plunge

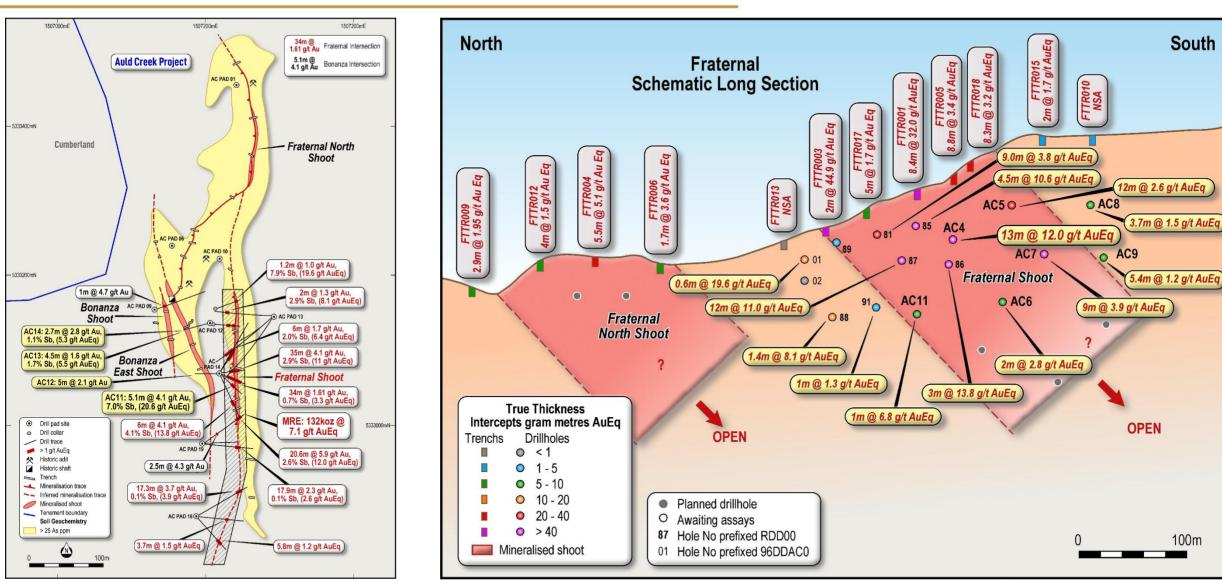


Significant high-grade gold mineralisation with proven depth extensions



#### Reefton: Auld Creek - Fraternal Shoots



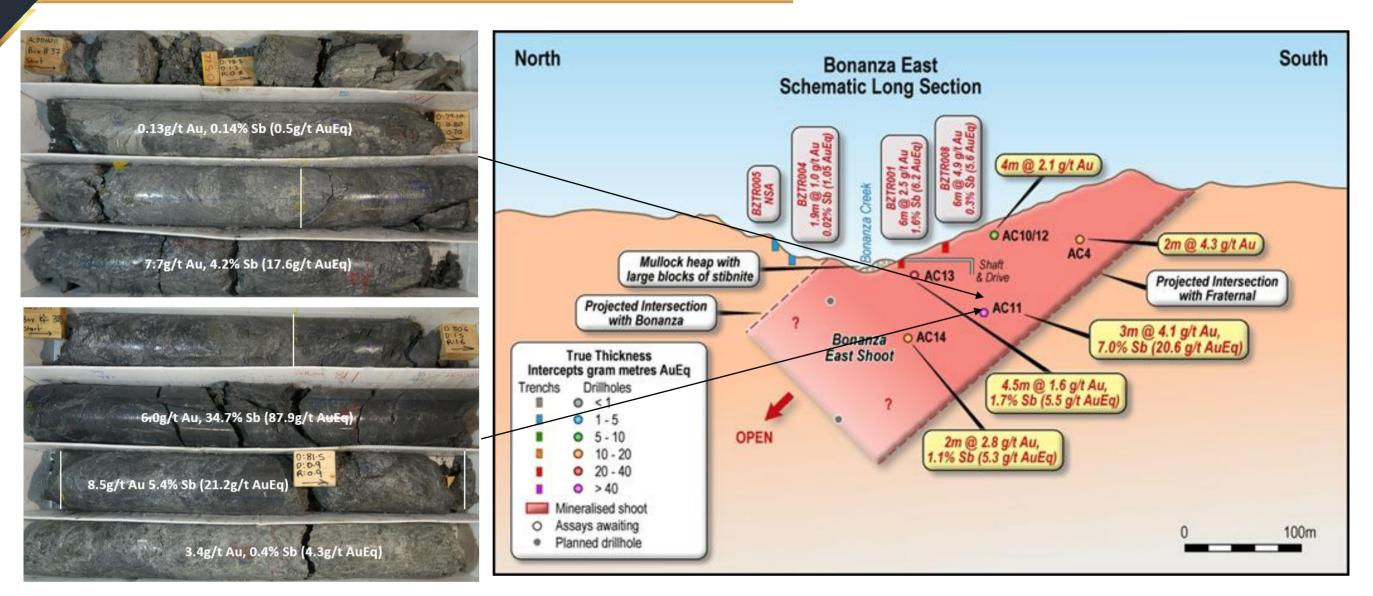


Auld Creek 4 high-grade Au-Sb shoots with significant depth potential



#### Reefton: Auld Creek - Bonanza East Shoot



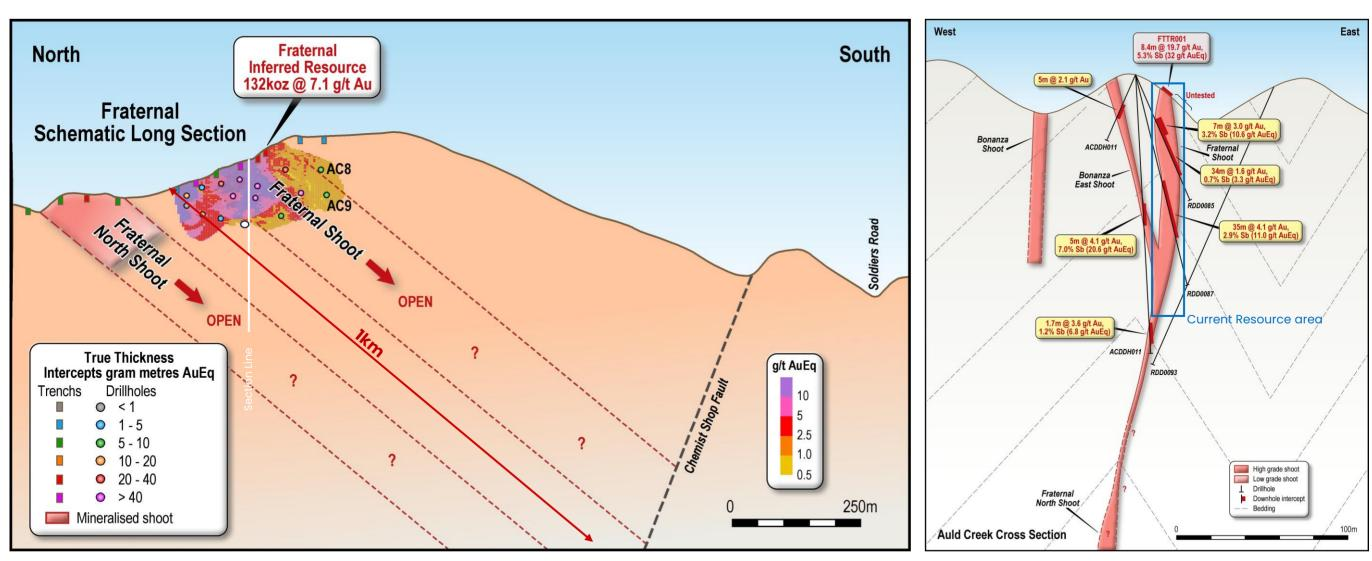


Drilling on the Bonanza East Shoot intersected high-grade Au Sb mineralisation in all holes.



### Reefton: Auld Creek - Potential 1km Down Dip Depth Extension



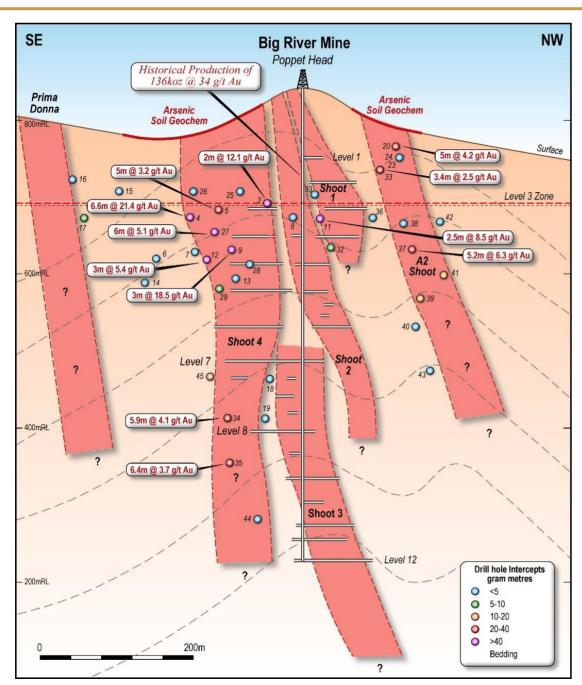


Fraternal Maiden MRE of 132koz @ 7.1g/t AuEq



## Reefton: Big River Historical Production 136koz @ 34.1g/t Au





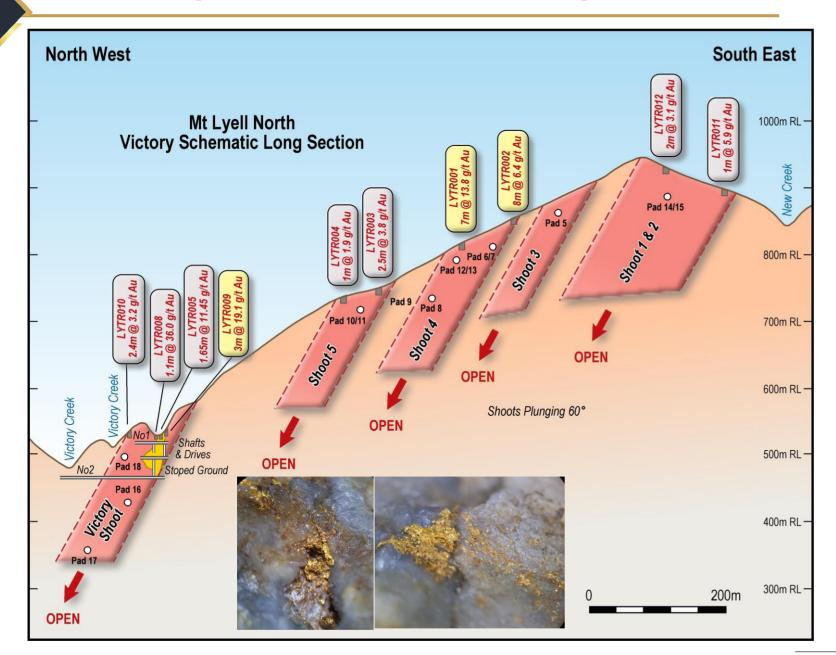
Closed during 1942 produced 136koz @ 34.1g/t Au
Inferred MRE 105koz @ 3.94g/t Au

Workings down to ~650m deep

| Big River Drill hole Intercepts |          |  |  |  |  |
|---------------------------------|----------|--|--|--|--|
| 6.6m @ 21.4g/t Au               | Shoot 4  |  |  |  |  |
| 3.0m @ 18.5g/t Au               | Shoot 4  |  |  |  |  |
| 2.0m @ 12.1g/t Au               | Shoot 4  |  |  |  |  |
| 6.0m @ 5.1g/t Au                | Shoot 4  |  |  |  |  |
| 5.9m @ 4.1g/t Au                | Shoot 4  |  |  |  |  |
| 5.2m @ 6.3g/t Au                | A2 Shoot |  |  |  |  |
| 5.0m @ 4.2g/t Au                | A2 Shoot |  |  |  |  |
| 2.5m @ 8.5g/t Au                | Shoot 1  |  |  |  |  |
|                                 |          |  |  |  |  |

### Reefton: Lyell - 4km strike from Alpine to United Victory - Drill Ready





#### **Mt Lyell North Trenches**

7.0m @ 13.8g/t Au

8.0m @ 6.3 g/t Au

#### **United Victory Channels**

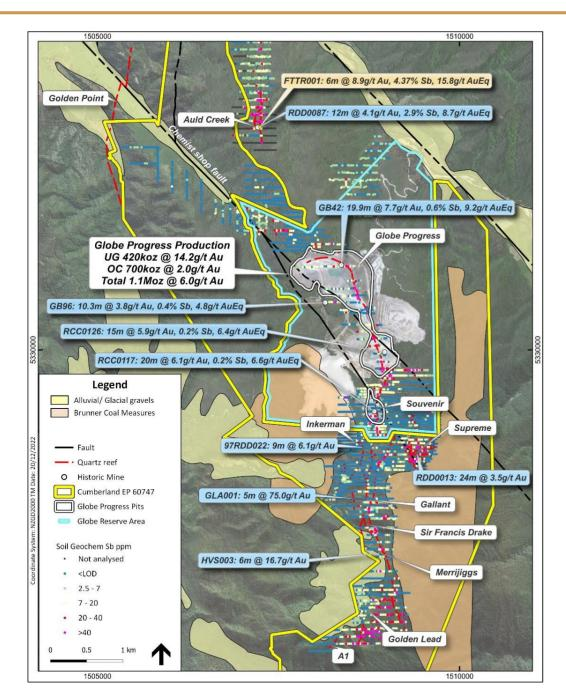
3.0m @ 19.1g/t Au

1.1m @ 36.0 g/t Au



### Reefton: Cumberland – 10km Strike from Auld Creek to Big River



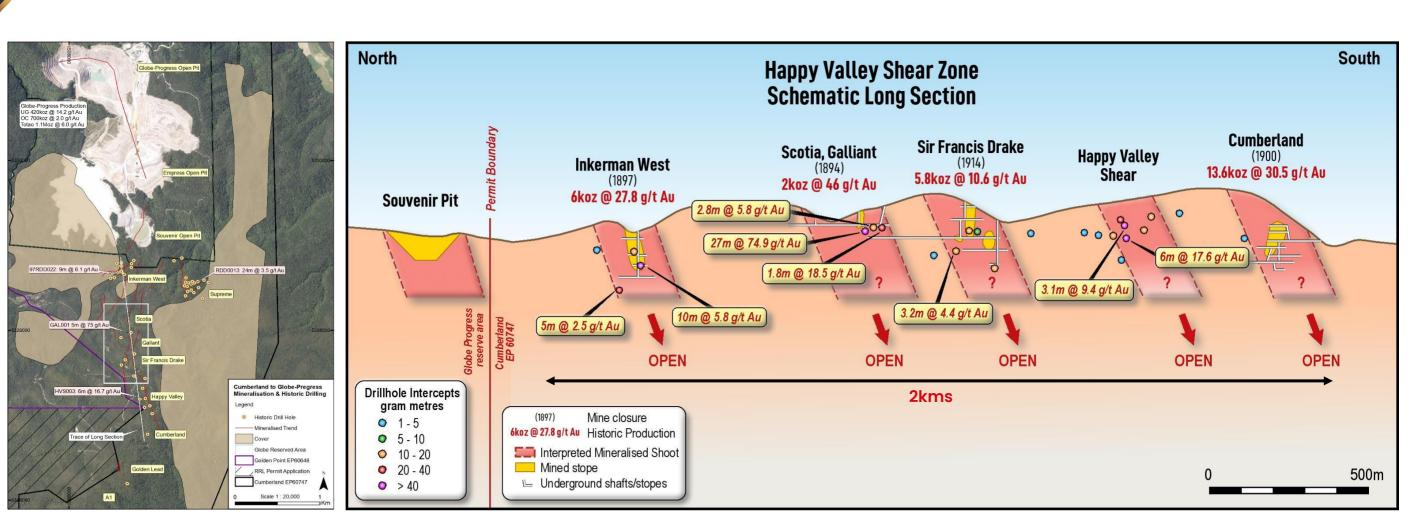


- Cumberland mineralisation extends for 3km south of the Globe Progress mine area and is open in all directions
- Gold's Globe Progress Mine produced 1.1 Moz @ 6g/t
   Au (420koz @ 12.2g/t Au UG and 700koz @ 2g/t Au in OceanaGold's recent OP)
- The Cumberland tenement follows the main structural corridor that hosts the larger mines in the Reefton field and links Siren to the Auld Creek Au-Sb prospect

High-grade gold & stibnite mineralisation extends for 10kms from Auld Creek to Big River

### Reefton: Cumberland Southern Extension of Globe Progress Mine



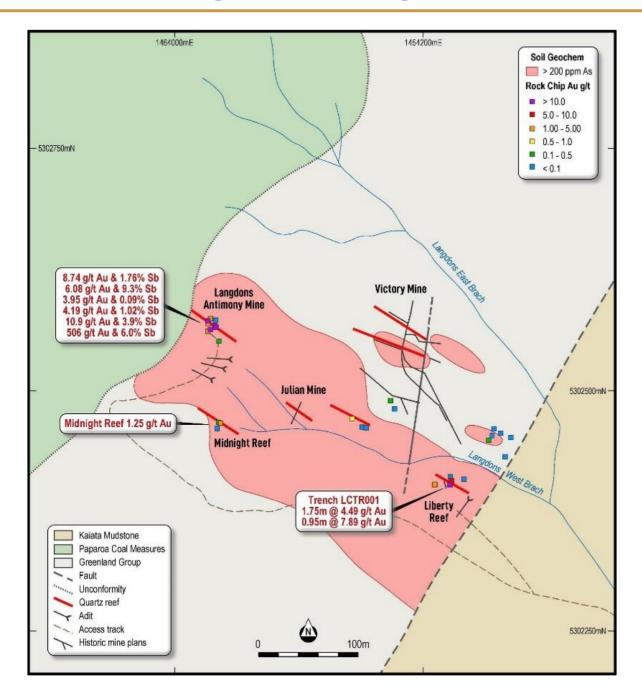


UG mine development potential for 6 high grade lodes over 2km strike



### Reefton: Langdons - High-Grade Gold & Antimony Results

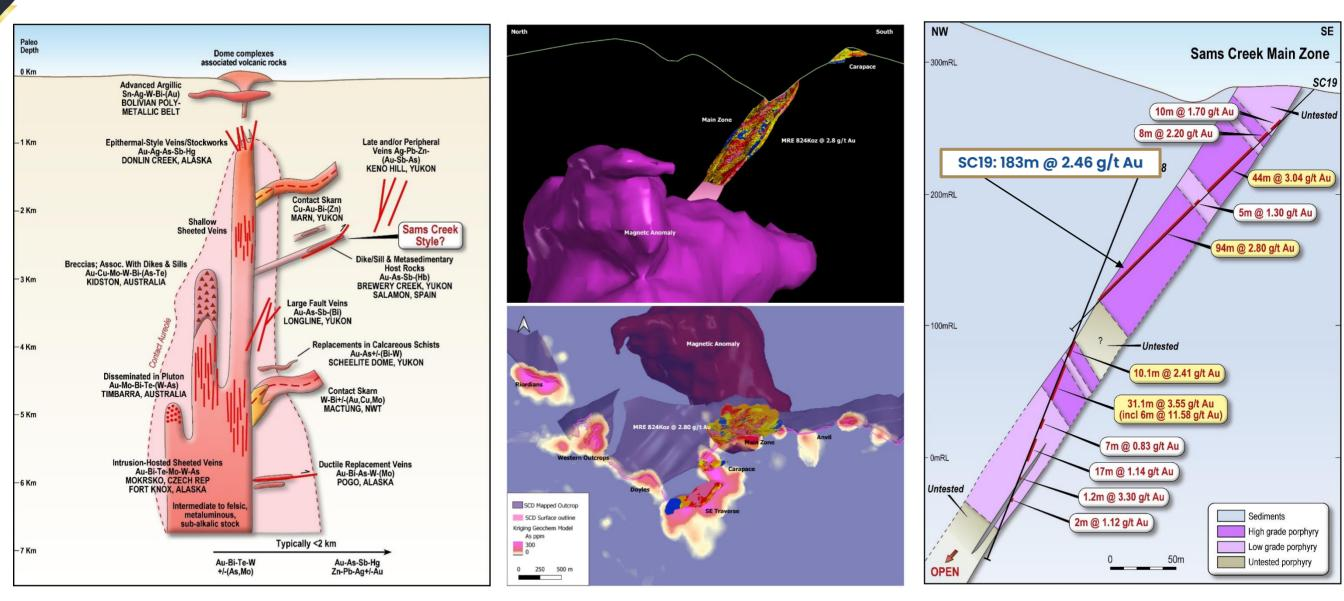




- Langdons is located in the Paporoa goldfield,
   ~50km SW of Reefton.
- High-grade Au-Sb reefs were mined in 1952 with historical grades up to 2,610g/t Au and 1,120g/t Ag.
- Surface rock samples up to 506g/t gold and 9.3% stibnite.
- Anomalous gold, stibnite and arsenic soil geochemistry extends over an additional 400m of strike length with several mapped quartz reefs.
- High-grade mineralised system extends to the edge of the overlying cover and is expected to continue.

### Sams Creek: JV with Oceana Gold - 824koz Resource





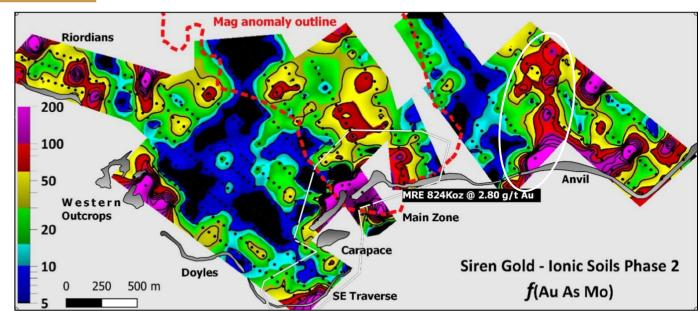
Porphyry Gold Deposit with Huge Exploration Upside - 7km Long x 50m Wide & Open at Depth

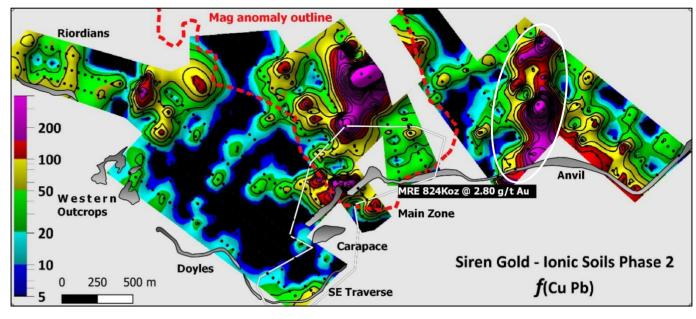


### Sams Creek: Main & Anvil Zones - Multi Million Ounce Potential



- Ionic Leach survey highlights the Main Zone MRE mineralisation and a second strong NNE trending Au-As-Mo anomaly at Anvil.
- The Anvil gold anomaly extends for over 1km down plunge and likely represents a buried mineralised fold hinge
- The Au-As-Cu-Pb anomalies reflect arsenopyrite, chalcopyrite and galena associated with the gold mineralisation.
- Rare Earth Elements (REE) were also detected, and the multi-element responses indicate potential for a large multi-metal, multi-phase mineral system at Sams Creek.
- The **Anvil Zone** has not been drilled and is potentially a repeat of the Main Zone (**824koz** resource) mineralisation.







### Rapid Progress Since IPO: Zero to 1.33 Moz AuEq in <3 Years



#### Global Resource Estimate at a 1.5g/t Au cut-off (100% basis)

| Project            | Status                  | Cut-<br>off g/t | Tonnes<br>Mt | Au<br>g/t | Sb<br>% | Ounces<br>koz | Sb<br>kt | AuEq<br>g/t | AuEq<br>koz |
|--------------------|-------------------------|-----------------|--------------|-----------|---------|---------------|----------|-------------|-------------|
| Sams Creek         | Indicated               | 1.5             | 3.29         | 2.80      |         | 295.6         |          | 2.80        | 295.6       |
| Total              | Indicated               | 1.5             | 3.29         | 2.80      |         | 295.6         |          | 2.80        | 295.6       |
| Sams Creek         | Inferred                | 1.5             | 5.81         | 2.83      |         | 528.8         |          | 2.83        | 528.8       |
| Alexander<br>River | Inferred                | 1.5             | 1.07         | 4.95      |         | 169.6         |          | 4.95        | 169.6       |
| Big River          | Inferred                | 1.5             | 0.83         | 3.94      |         | 105.5         |          | 3.94        | 105.5       |
| Supreme            | Inferred                | 1.5             | 1.05         | 2.71      |         | 103.3         |          | 2.71        | 103.3       |
| Auld Creek         | Inferred                | 1.5*            | 0.58         | 3.53      | 1.5     | 65.8          | 8.7      | 7.10        | 132.4       |
| Total              | Inferred                | 1.5             | 9.34         | 3.20      |         | 973           | 8.7      | 3.42        | 1039.6      |
| Total              | Indicated +<br>Inferred | 1.5             | 12.63        | 3.10      |         | 1,268.6       | 8.7      | 3.26        | 1,335.2     |

<sup>\*</sup>Based on gold equivalent formula of AuEq = Au g/t + 2.36 x Sb% using a gold price of US\$1,750/oz & antimony price of US\$13,000 per tonne.



<sup>&</sup>lt;sup>1</sup>Siren owns 81.2% of the Sams Creek Project.

### **Company Snapshot**





Fellow of the Australian Institute of Mining and Metallurgy (FAusIMM) with 45 years of OP & UG contract mining experience globally.





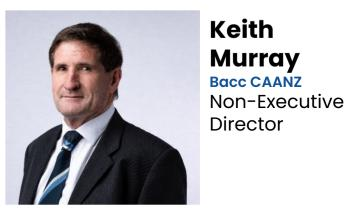
Geologist with 35+ years of mining & geology experience in NZ Responsible for >3Moz discoveries at Macraes, Reefton and Sams Creek Graduate from Otago University.





Mining Engineer with more than 25 years' operational & technical experience across underground & open pit operations. Currently Managing Director & CEO of Panoramic Resources.

Victor
Rajasooriar
BEng (Mining)
MAUSIMM
Non-Executive
Director

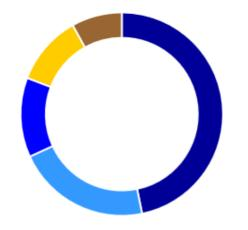


Chartered accountant with 40 years experience at General Manager level in audit, accounting, tax, finance, treasury and corporate governance.

#### Capital Structure

| <u>oapitai stractare</u>   |             |
|----------------------------|-------------|
| ASX Code                   | SNG         |
| Share Price                | 7 Cents     |
| Shares on Issue            | 160,885,137 |
| Options/Performance Rights | 29,973,085  |
| Market Capitalisation      | <\$10m      |

#### **Major Shareholders**



- BBR Group 13.47%
- HSBC Custodian Nominees 6.75%
- HSBC Custodian Nominees GSI EDA 3.42%
- Lynden Investments Group 3.02%
- HGL Investments Pty Ltd 2.18%



### **Key Takeaways**

- Significant growth since listing with a Global Resource from zero to 1.3Moz @ 3.3g/t AuEq
- Exposure to high-grade Antimony, a key critical & strategic metal
- Siren is significantly undervalued with a low Market Cap of <\$10M</li>
- Strong support for mining & critical mineral extraction all over New Zealand.

### "Mining is Back"

- Shane Jones, Minister for Resources, New Zealand -





# Thank you

**ASX: SNG** 

Brian Rodan | Executive Chairman Paul Angus | Technical Director

T: (08) 6458 4200
E: admin@sirengold.com.au
W: www.sirengold.com.au

