

Reefton & Sams Creek New Zealand

Exploration Update 29 November 2022

ASX: SNG

Disclaimer and Forward-looking Statements



These presentation materials and the accompanying verbal presentation (together, the Presentation Materials) have been prepared by Siren Gold Limited ACN 619 211 826 (Company).

These Presentation Materials are for information purposes only. The Presentation Materials do not comprise a prospectus, product disclosure statement or other offering document under Australian law (and will not be lodged with the Australian Securities and Investments Commission) or any other law. The Presentation Materials also do not constitute or form part of any invitation, offer for sale or subscription or any solicitation for any offer to buy or subscribe for any securities nor shall they or any part of them form the basis of or be relied upon in connection therewith or act as any inducement to enter any contract or commitment with respect to securities. These Presentation Materials do not constitute an offer to sell or a solicitation to buy, securities in the United States of America.

The Presentation Materials are not investment or financial product advice (nor tax, accounting, or legal advice) and are not intended to be used for the basis of making an investment decision. Recipients should obtain their own advice before making any investment decision.

Certain statements contained in the Presentation Materials, including information as to the future financial or operating performance of the Company and its projects, are forward looking statements. Such forward looking statements: a) are necessarily based upon several estimates and assumptions that, while considered reasonable by the Company, are inherently subject to significant technical, business, economic, competitive, political; and social uncertainties and contingencies; b) involve known and unknown risks and uncertainties that could cause actual events or results to differ materially from estimated or anticipated events or results reflected in such forward-looking statements; and c) may include, among other things, statements regarding estimates and assumptions in respect of prices, costs, results and capital expenditure, and are or may be based on assumptions and estimates related to future technical, economic, market, political, social and other conditions. The Company disclaims any intent or obligation to publicly update any forward-looking statements, whether as a result of new information, future events or results or otherwise. The words "believe", "expect", "anticipate", "indicate", "contemplate", "target", "plan", "intends", "continue", "budget", "estimate", "may", "will", "schedule" and similar expressions identify forward looking statements. All forward looking statements contained in the Presentation Materials are qualified by the foregoing cautionary statements. Recipients are cautioned that forward looking statements are not guarantees of future performance and accordingly recipients are cautioned not to put undue reliance on forward looking statements due to the inherent uncertainty therein.

The Company has prepared the Presentation Materials based on information available to it at the time of preparation. No representation or warranty, express or implied, is made as to the fairness, accuracy or completeness of the information, opinions and conclusions contained in the Presentation Materials. To the maximum extent permitted by law, the Company, its related bodies corporate (as that term is defined in the Corporations Act 2001 (Commonwealth of Australia)) and the officers, directors, employees, advisers and agents of those entities do not accept any responsibility or liability including, without limitation, any liability arising from fault or negligence on the part of any person, for any loss arising from the use of the Presentation Materials or its contents or otherwise arising in connection with it.

COMPETENT PERSONS STATEMENT

The information contained in this report relating to exploration results, exploration targets and mineral resources has been previously reported by the Company; Sams Creek Mineral Resource Estimate exceeds 800,000z at higher grade – 17 November 22; New high-grade Gold and Stibnite intersected at Auld Creek – 3 November 2022; Alexander River and Big River progress – 28 October 2022; High-grade Gold intersected on 4km Soil Anomaly at Lyell – 14 October 22; Exceptional high-grade Gold & Stibnite at Auld Creek – 4 October 22; Alexander River Maiden Mineral Resource Estimate – 20 July 22; Siren Expands Exploration Strategy –20 July 22; Big River A2 Shoot extended t 200m – 11 July 22; Another High-grade intersection at Alexander River – 6 July 22; Exciting potential at Sirens Auld Creek Project – 9 Jun 22; Siren Gold Acquires Sams Creek Gold Project – 3 Jun 22; Siren Gold Pegs High Grade Langdons Reef at Reefton – 10 May 22; New 3km Gold Zone Discovered at Lyell – 4 April 22; Spectacular Siren Strike – 2.5m @ 358g/t Au – 31 Mar 22; Compelling Comparisons on Reefton and Fosterville Deposits – 25 March 22; Siren Continues to Intercept high Grade Mineralisation – 17 March 22; New 3km mineralised zone discovered at St George – 16 Feb 22; New 3km Cold Intersected at Alexander River – 16 Dec 21; Scoping Study for Process Plant at Reefton – 28 Oct 21; Siren Significantly Extends Mineralisation at Big River –19 April 21 (Announcements). The Company confirms that it is not aware of any new information or data that would materially affects the information included in the Announcements and, in the case of estimates of mineral resources, released on 20 July 2022 and 5 October 2022, that all material assumptions and technical parameters underpinning the estimates continue to apply and have not materially changed.

Siren Gold



New Zealand Explorer



~1000km² tenement package

Large historic goldfield closed during WWII



EXTREMELY UNDER-EXPLORED

HIGHLY PROSPECTIVE

+35km long structural corridor

Little previous exploration

Previous Gold production + 2Moz @~16g/t



PROVEN MINING ADDRESS

FOCUSED ON HIGH

GRADE REEFTON

GOLDFIELD & SAMS

CREEK PORPHYRY

High Grade Antimony

84 UG mines

+8 Million Ounces Alluvial

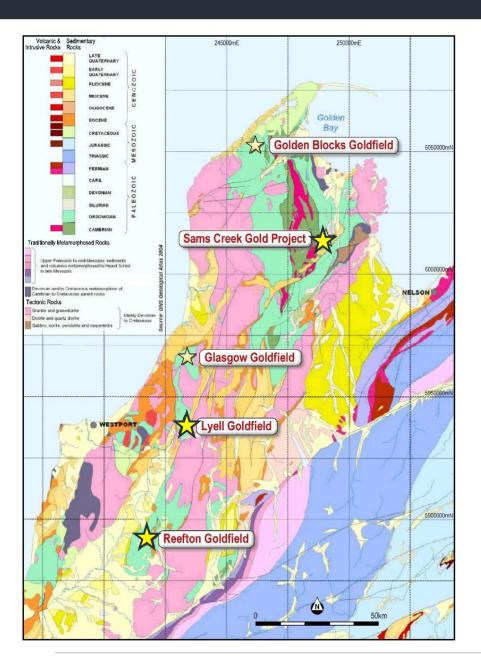


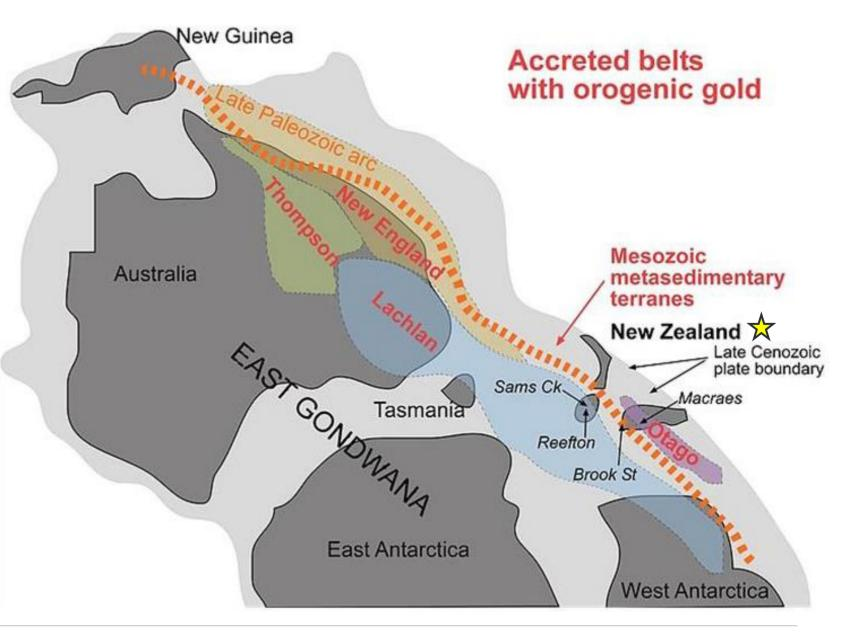
SIX INDIVIDUAL MINE POTENTIAL AREAS Alexander River Big River Lyell Goldfield Auld Creek Reefton South Sams Creek

Siren Gold | Exploration Update | www.sirengold.com.au

ASX: SNG

Reefton & Sams Creek : Originally part of the Lachlan Fold Belt





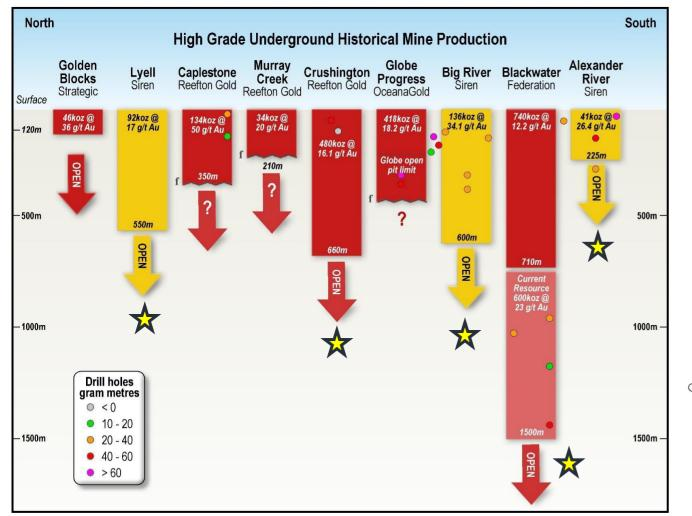
SIRENGOLD

Reefton Goldfield: 100 Years of Historical Mining

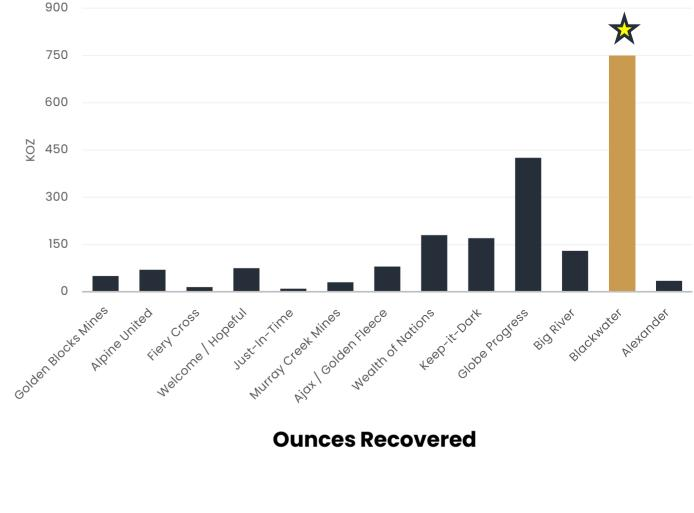


Underground at Blackwater Mine 1900's

Reefton Goldfield: Unmined Potential Since WWII



Entire Reefton Goldfield Unexplored with Modern Techniques



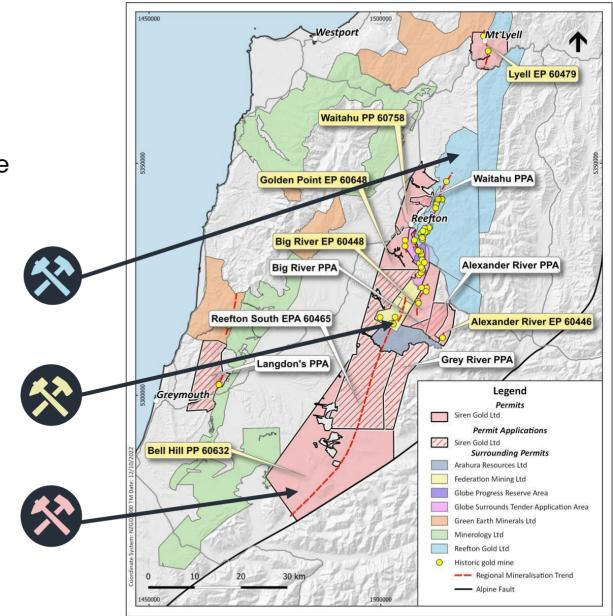
Blackwater Mine closed 1952.



Historical Reefton Goldfield: +35km long structural corridor



- Most mining ceased during WWII after recovering 2Moz gold @ 16g/tAu from underground.
- Alluvial mining produced 8M oz and continuing
- Siren Gold has a dominant 1,000 m² tenement package
- Neighbours are:
 - Reefton Goldfields Private, backed by Eric Sprott and Oliver Lennox-King
 - Federation Mining Limited Developing twin declines at the Blackwater mine.
 - Private company backed by Australian Super & NZ Govt
 - Siren Gold backed by Top 50 and the ASX
 - Supportive NZ government and Reefton is a large mining community



Stibnite: Reefton Goldfield contains significant Antimony

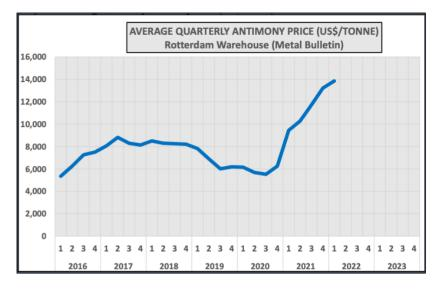




- Antimony is critical to the world's clean energy transition, especially the semiconductor and defence sectors.
- China and Russia combined produce approximately 82% of current world production.
- Antimony is a critical element in lithium-ion batteries and the next generation of liquid metal batteries that lead to scalable energy storage for wind and solar power.

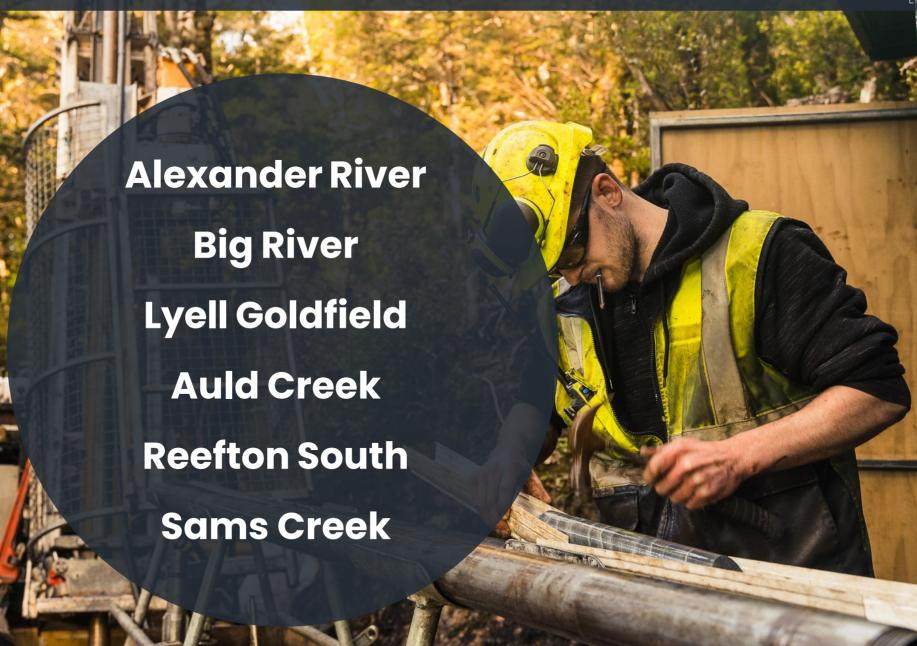


- Gold equivalent formula (AuEq = Au g/t + 1.58 x Sb %) used by Mandalay Resources Pty Ltd based on the Costerfield Mine VIC.
- Gold price of US\$1,700 per ounce, antimony price of US\$8,500 per tonne.



Siren Gold has Six Key Projects

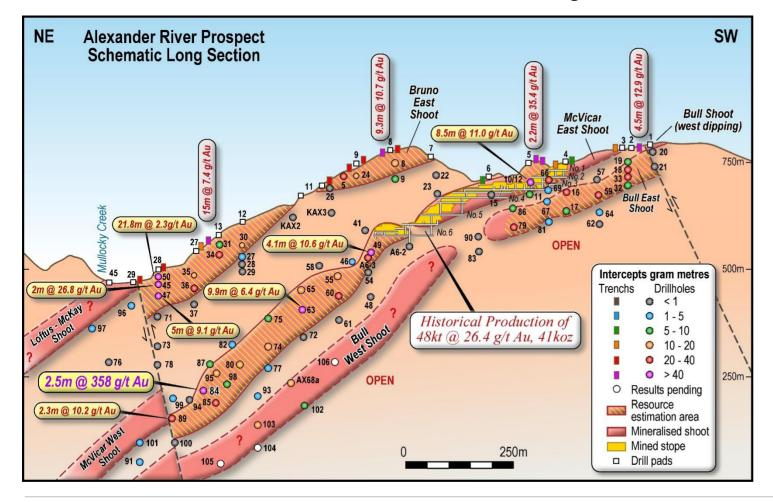




Siren Gold | Exploration Update | www.sirengold.com.au

Alexander River Mine: Produced 41koz at 26.4g/t (15g/t Au Cut Off)

- Mine closed in 1942 due to WWI
- 1.2km quartz Reef trenching +800m long, **4m wide @~8g/tAu**.
- Maiden Mineral Resource Estimate 131koz @ 4.1g/t Au



Best Drill Holes

2.5m@358g/tAu 3.0m@10.8g/tAu 8.0m@11.0g/tAu 2.0m@26.8g/tAu 4.1m@10.6g/tAu 5.0m@8.7g/tAu 2.1m@19.3g/tAu





Alexander River: McVicar West shoot 2.5m @ 358g/t Au



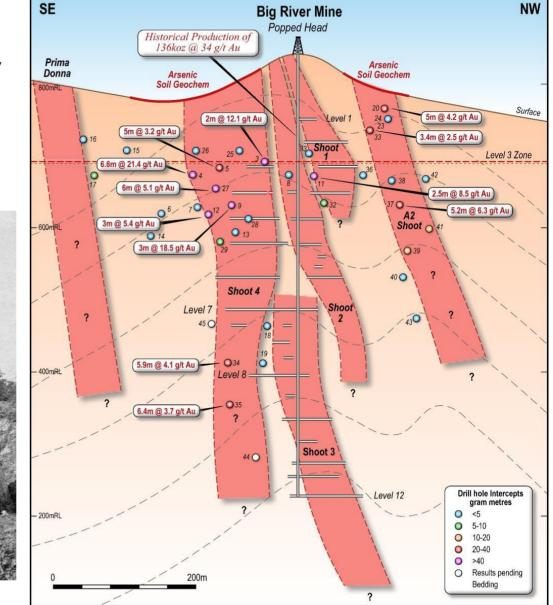


Big River: Produced 136koz @ 34.1g/t Au (15g/t Au Cut Off)

- Mined closed during WW II in 1942
- Siren Exploration Target of 100-125koz @ 7-9g/t Au¹. Shoot 4 only
- Big River contains massive **Stibnite veins**
- Siren Maiden Resource Estimate Early 2023

6.6m @ 21.4g/t Au	Shoot 4
3.0m @ 18.5g/t Au	Shoot 4
2.0m @ 12.1g/t Au	Shoot 4
6.0m @ 5.1g/t Au	Shoot 4
5.9m @ 4.1g/t Au	Shoot 4
5.2m @ 6.3g/t Au	A2 Shoot
5.0m @ 4.2g/t Au	A2 Shoot
2.5m @ 8.5g/t Au	Shoot 1

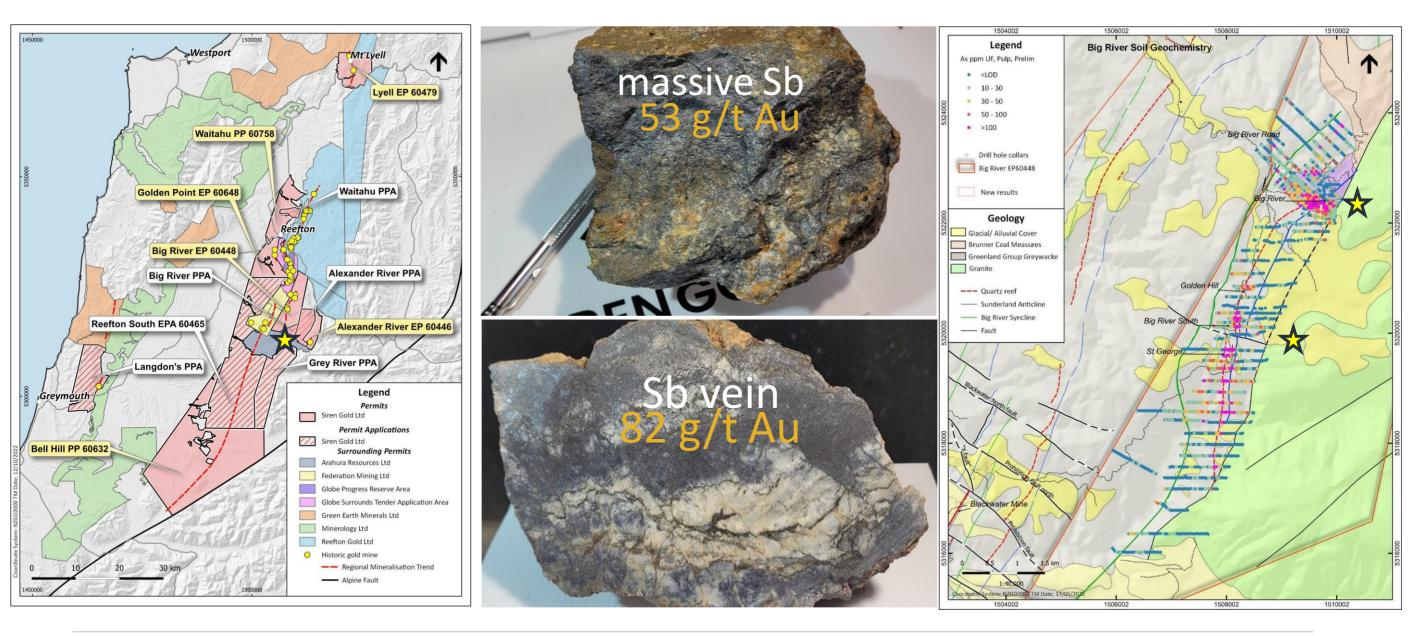
Note 1: The potential quantity and grade of this Exploration Target is conceptual in nature as there has been insufficient exploration to estimate a Mineral Resource and it is uncertain if further exploration will result in the estimation of a Mineral Resource.





Big River: 4km+ Anomalous Strike Length






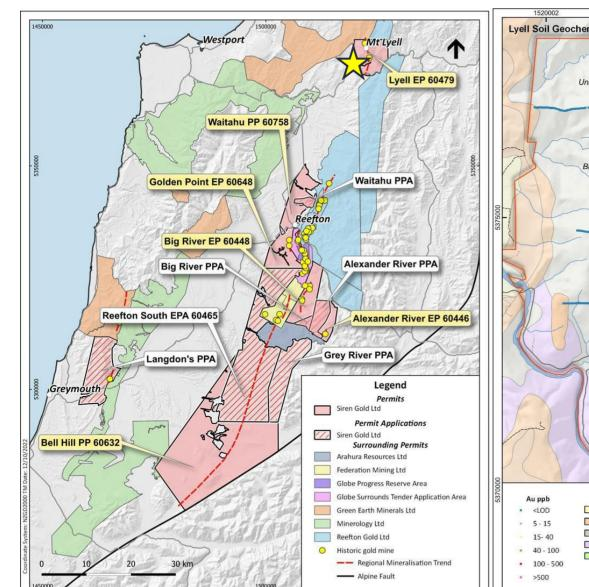
Lyell Goldfield: Produced 91,000 oz @ 18.4g/t up to 1911

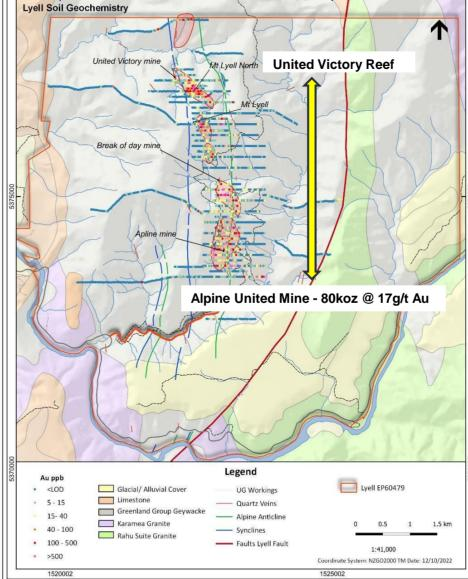


Lyell Goldfield Mine & Battery



Lyell Goldfield: 4km strike from Alpine to Victory Mines









United Victory Reef Outcrop



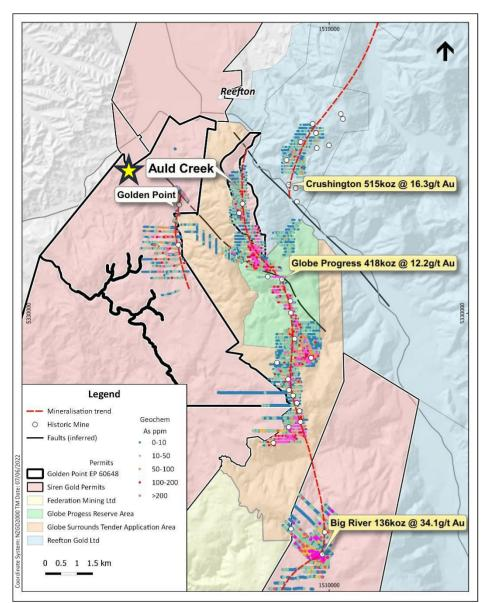
Lyell Goldfield: Victory Reef Gold Specimen Pieces



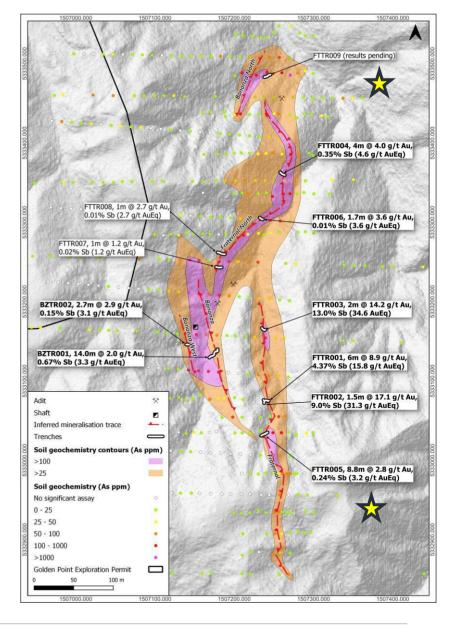


Auld Creek 2km Anomalous Zone: Gold & Stibnite










Auld Creek: Trenching (6m @ 15.8g/t AuEq) FTTR001



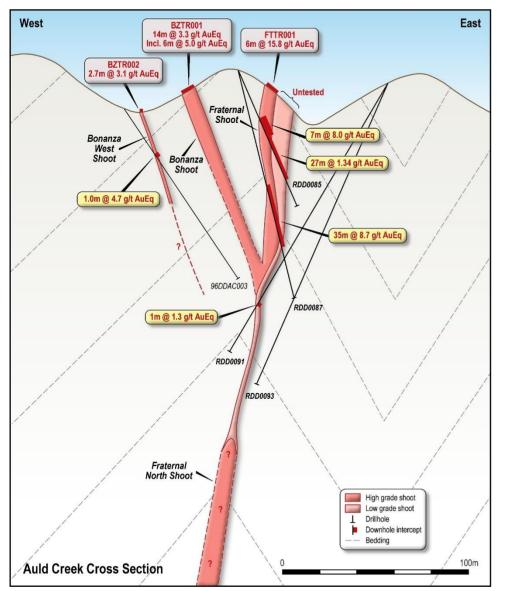
6m @ 8.9g/t Au, 4.4% Sb – 15.8 g/t AuEq

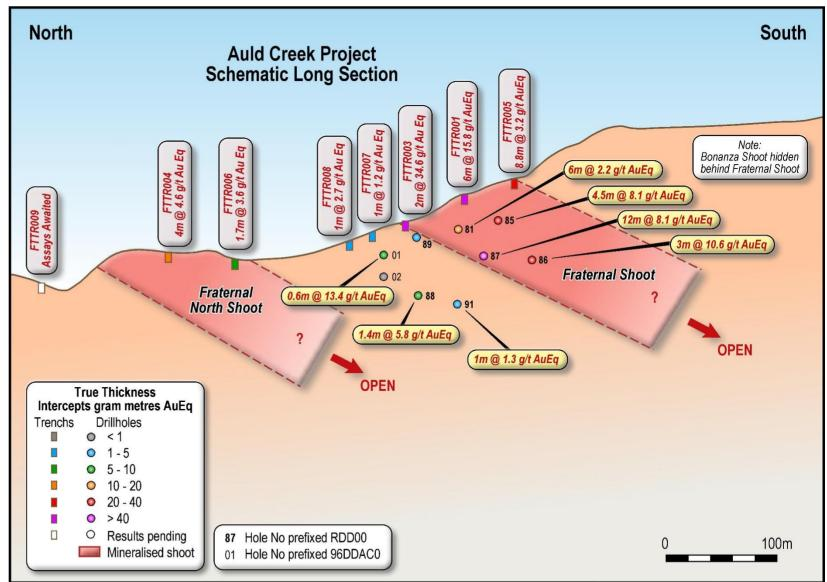


Gold equivalent formula (AuEq = Au g/t + 1.58 × Sb %) used by Mandalay Resources Ltd for the Costerfield mine (refer Mandalay Technical Report, 2022 dated 25 March 2022). The formula is based on a gold price of US\$1,700 per ounce, antimony price of US\$8,500 per tonne and metal recoveries of 93% for gold and 95% for antimony.

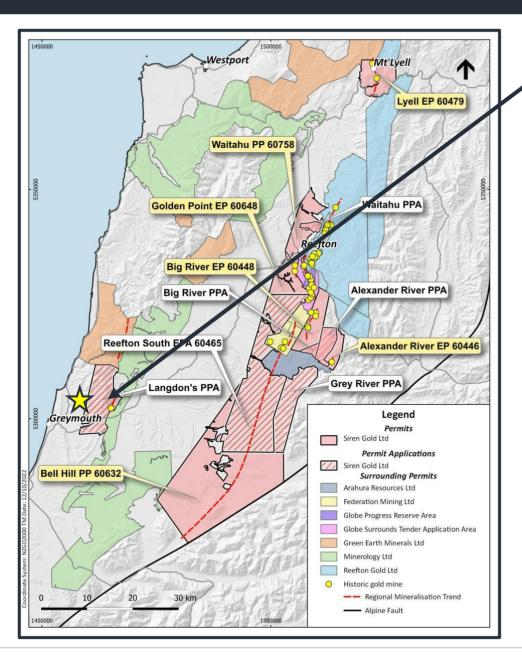
Auld Creek 2km Anomalous zone: Gold & Stibnite







Langdons: 500m Anomalous Gold & Stibnite zone

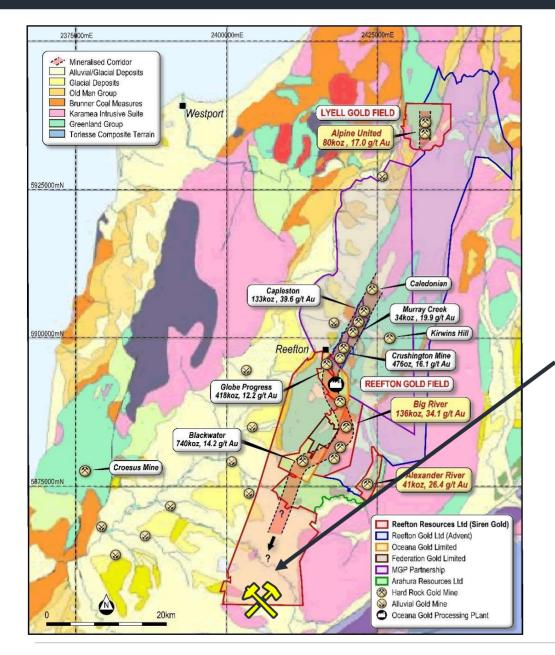


- The Langdons area contains a number of high-grade Au-Sb reefs
- Early reported grades were up to 2,610g/t Au and 1,120g/t Ag.
- One hole drilled 1936 at Victory Reef hit Im @ 30g/t.
- Thin quartz veinlets with stringers of stibnite found at Langdons Reef were reported to return "no less than two ounces of gold"
- Anomalous gold, stibnite and arsenic soil geochemistry have been found over a strike length of 500m to date.

SIRENGOLD

Reefton South: Significant Exploration Corridor

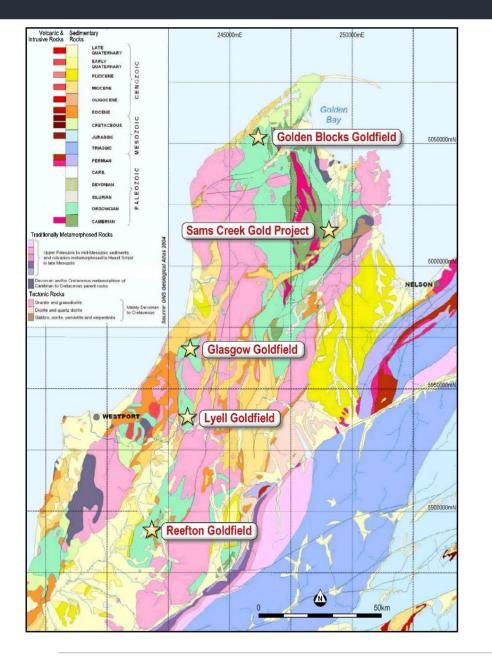


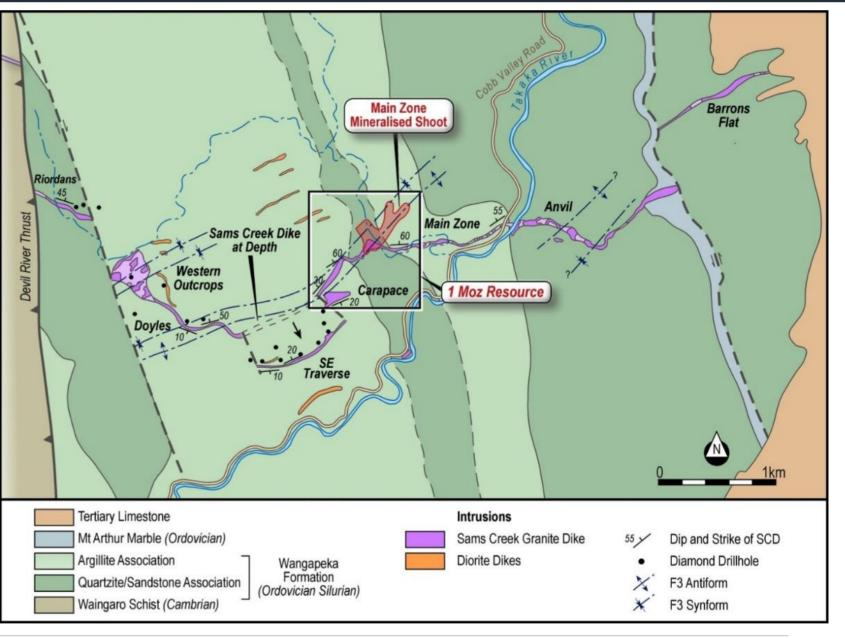


- The Reefton South Tenement is ~333sq. km and is considered to be an ~20km+ extension of the Reefton Goldfield, but undercover.
- These Greenland Group rocks lie beneath a glacial moraine cover which has masked outcrop from previous explorers.
- Huge opportunity exists for new discoveries with deeper drilling and by applying modern techniques.

Sams Creek: 7km long mineralized dyke ~ 0.8 Million Oz





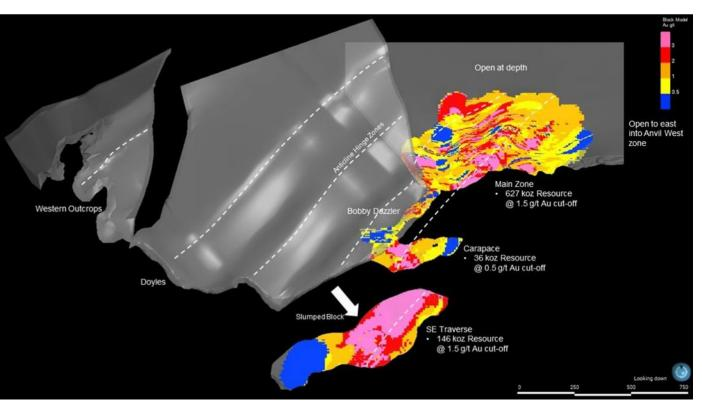


Sams Creek Mineral Resource Estimate



2022 Sams Creek Mineral Resource Estimate - 1.5g/t cut-off					
Prospect	Status	Cut-Off (g/t)	Tonnes (Mt)	Au (g/t)	Ounces (koz)
Main Zone	Indicated	1.5	2.68	3.05	295.6
Main Zone	Inferred	1.5	2.68	3.10	330.0
SE Traverse	Inferred	1.5	1.17	3.72	146.1
Carapace	Inferred	0.5	0.54	2.06	36.0
Total	1&1		8.91	2.82	807.8

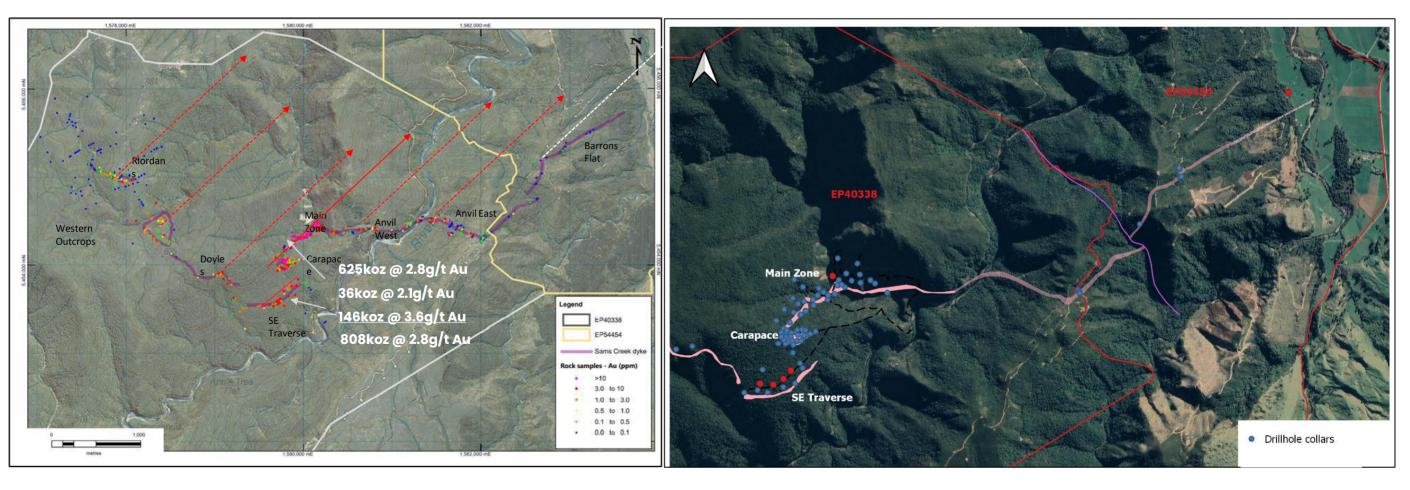
2022 Sams Creek Mineral Resource Estimate - 1.85g/t cut-off					
Prospect	Status	Cut-Off (g/t)	Tonnes (Mt)	Au (g/t)	Ounces (koz)
Main Zone	Indicated	1.85	3.29	2.80	262.6
Main Zone	Inferred	1.85	3.79	2.71	266.5
SE Traverse	Inferred	1.85	1.28	3.56	140.5
Carapace	Inferred	0.5	0.54	2.06	36.0
Total	1&1		7.07	3.10	705.7



Plan view of undrilled SCD (grey) and new MRE block model (magenta high grade, blue low grade).

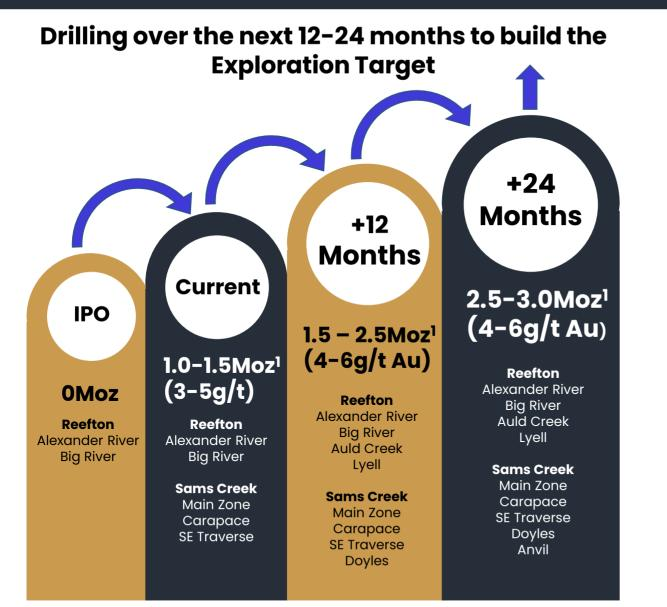
Sams Creek remains open in all directions with significant potential for resource growth





Siren Gold Summary: 24 Months Targeting 3 Million Oz







Scoping study on new processing plant ongoing, average recoveries expected to be ~90-92%.

Si	Siren Gold Global Resource estimate (100% basis)				
Project	Status	Cut-off (g/t)	Tonnes (Mt)	Au (g/t)	Ounces (koz)
Sams Creek	Indicated	1.5	3.29	2.8	295.6
Total	Indicated		3.29	2.8	295.6
Sams Creek	Inferred	1.5	5.61	2.9	512.1
Alexander River*	Inferred	1.5	1.00	4.1	131.0
Total	Inferred		6.61	3.1	643.1
Total	Indicated & Inferred		9.90	3.0	938.7

Note 1: The potential quantity and grade of this Exploration Target is conceptual in nature as there has been insufficient exploration to estimate a Mineral Resource and it is uncertain if further exploration will result in the estimation of a Mineral Resource.

Board of Directors





Brian Rodan FAusImm Managing Director



Paul Angus BSC Hons Geology MAUSIMM Executive Technical Director



Keith Murray Bace CAANZ Non-Executive Director

Capital Structure

ASX Code	SNG
Share Price	21cents
Shares on Issue	116,925,475
Options/Performance Rights	14,293,262
Market Capitalisation	\$24.5m
Cash	~\$2.4m



Major Shareholders

- BBR Group 16.82%
- BNP Paribas Nominees Pty Ltd 4.90%
- National Nominees Ltd 3.20%
- Lynden Investments Group 2.44%
- Beaurama Pty Ltd 2.14%



Brian Rodan | Executive Chairman

Paul Angus | Technical Director

T: + 61 (8) 6458 4200 E: admin@sirengold.com.au W: sirengold.com.au

ASX CODE: SNG